Site Inventory Form State Historical Society of Iowa (November 2005)	☐ Contributes to a potent	nown boundaries (enter in pontributing \square Noncontributing \square Noncontributial district with yet unknow (any that apply) \square Listed Compliance (R&C) Numb	nventory no.) 92-00349 ibuting own boundaries □ De-listed □ NHL □ DOE
1. Name of Property			
historic name Richards Brothers	s Building		
other names/site number North	Side Cafe, Winga's Cafe, [Downtown Survey Map #	DT- 124
2. Location			
street & number 106 West Main			
city or town <u>Washington</u>		vicinity, cou	unty <u>Washington</u>
Legal Description: (If Rural) Towns	hip Name Tow	nship No. Range No	Section Quarter of Quarter
(If Urban) Subdivision Origi		Lot(s) 7 E 22 ft.	
3. State/Federal Agency Certific			
4. National Park Service Certific5. Classification	cation [Skip this Section]		
Category of Property (Check only o	ne box) Number of Resour	rces within Property	
building(s)	If Non-Eligible Prop		operty, enter number of:
district site	Enter number of:buildings		Noncontributing buildings
structure	sites	<u>1</u>	sites
object	structures	s <u> </u>	structures
•	objects		objects
	_ Total	<u> </u>	Total
Name of related project report or m	ultiple property study (Enter		of a multiple property examination). prical Architectural Data Base Number
6. Function or Use			
Historic Functions (Enter categories	from instructions)	Current Functions (En	ter categories from instructions)
02E05 Hardware		70 Vacant	
02G01 Restaurant - cafe			
7. Description			
Architectural Classification (Enter	er categories from instructions)	Materials (Enter categorie	s from instructions)
09F05: Commercial / brick front		foundation	04: Stone
05B Italianate		walls (visible material)	03 Brick
		roof	
		other	
Narrative Description (SEE C 8. Statement of Significance	ONTINUATION SHEETS, V	WHICH MUST BE COMF	PLETED)
Applicable National Register Criteri	a (Mark "x" representing your opin	nion of eligibility after applying	relevant National Register criteria)
		roperty is associated with	
☐ Yes ☒ No ☐ More Research Re	ecommended B Pr	roperty is associated with	the lives of significant persons.
✓ Yes ☐ No ☐ More Research Re☐ Yes ☐ No ☐ More Research Re			chitectural characteristics. information in archeology or history.
_ 169 _ INO _ INIOIE RESEARCH RE	Commended D Pl	operty yielus signilicant	inionnation in archeology of filstory.

Criteria Considerations	District No. 11 - 1 00 000 40
Criteria Considerations	District Number <u>92-00349</u>
ontona conorationo	
A Owned by a religious institution or used E A reconstructed building, obj	ject, or structure.
for religious purposes. B Removed from its original location. F A commemorative property. G Less than 50 years of age or	r achieved significance within the past
C A birthplace or grave. 50 years.	r define ved significance within the past
D A cemetery	
Areas of Significance (Enter categories from instructions) Significant Dates Construction date	
	heck if circa or estimated date
02: Architecture	valion
Significant Person (Complete if National Register Criterion B is marked above) Architect/Builder Architect	
Builder	
Narrative Statement of Significance (SEE CONTINUATION SHEETS, WHI	ICH MUST BE COMPLETED)
9. Major Bibliographical References	
Bibliography See continuation sheet for citations of the books, articles, and other sources used in 10. Geographic Data	preparing this form
UTM References (OPTIONAL)	
Zone Easting Northing Zone Easting	Northing
1 2 3	
3 <u> </u>	
See continuation sheet for additional UTM references or comments	
11. Form Prepared By	
name/title Michael Kramme, commission member Rebecca	a L. McCarley, consultant, Davenport
	a z. modandy, domeditant, Baromport
	date <u>May 27, 2012</u>
organization Washington Historic Preservation Commission	, , ,
organization <u>Washington Historic Preservation Commission</u> street & number <u>City Hall – 215 E. Washington St</u>	date May 27, 2012
organizationWashington Historic Preservation Commission street & numberCity Hall - 215 E. Washington St city or townWashingtonstate_ ADDITIONAL DOCUMENTATION (Submit the following items with the completed form)	date <u>May 27, 2012</u> telephone <u>319-653-6584</u>
organization Washington Historic Preservation Commission street & number City Hall – 215 E. Washington St city or town Washington state ADDITIONAL DOCUMENTATION (Submit the following items with the completed form) FOR ALL PROPERTIES 1. Map: showing the property's location in a town/city or township. 2. Site plan: showing position of buildings and structures on the site in relation to public 3. Photographs: representative black and white photos. If the photos are taken as part curator of the negatives or color slides, a photo/catalog sheet needs to be included with needs to be provided below on this particular inventory site: Roll/slide sheet # Frame/slot # Frame/sl	telephone 319-653-6584 lowa zip code 52353 road(s). t of a survey for which the Society is to be the the negatives/slides and the following Date Taken
organization Washington Historic Preservation Commission street & number City Hall – 215 E. Washington St city or town Washington state ADDITIONAL DOCUMENTATION (Submit the following items with the completed form) FOR ALL PROPERTIES 1. Map: showing the property's location in a town/city or township. 2. Site plan: showing position of buildings and structures on the site in relation to public 3. Photographs: representative black and white photos. If the photos are taken as part curator of the negatives or color slides, a photo/catalog sheet needs to be included wit needs to be provided below on this particular inventory site: Roll/slide sheet # Frame/slot # Frame/slo	telephone 319-653-6584 lowa zip code 52353 road(s). t of a survey for which the Society is to be the the negatives/slides and the following Date Taken
organization Washington Historic Preservation Commission street & number City Hall – 215 E. Washington St city or town Washington state ADDITIONAL DOCUMENTATION (Submit the following items with the completed form) FOR ALL PROPERTIES 1. Map: showing the property's location in a town/city or township. 2. Site plan: showing position of buildings and structures on the site in relation to public 3. Photographs: representative black and white photos. If the photos are taken as part curator of the negatives or color slides, a photo/catalog sheet needs to be included wit needs to be provided below on this particular inventory site: Roll/slide sheet # Frame/slot # Frame/slot # Frame/slot # Frame/slot # Frame/slot # See continuation sheet or attached photo & slide catalog sheet for list of photo roll or Photos/illustrations without negatives are also in this site inventory file. FOR CERTAIN KINDS OF PROPERTIES, INCLUDE THE FOLLOWING AS WEI 1. Farmstead & District: (List of structures and buildings, known or estimated year built, and co 2. Barn: a. A sketch of the frame/truss configuration in the form of drawing a typical middle be b. A photograph of the loft showing the frame configuration along one side. c. A sketch floor plan of the interior space arrangements along with the barn's exterion State Historic Preservation Office (SHPO) Use Only Below This Line	telephone 319-653-6584 lowa zip code 52353 road(s). t of a survey for which the Society is to be the the negatives/slides and the following Date Taken Onter Taken Date Taken
organization Washington Historic Preservation Commission street & number City Hall – 215 E. Washington St city or town Washington state ADDITIONAL DOCUMENTATION (Submit the following items with the completed form) FOR ALL PROPERTIES 1. Map: showing the property's location in a town/city or township. 2. Site plan: showing position of buildings and structures on the site in relation to public 3. Photographs: representative black and white photos. If the photos are taken as part curator of the negatives or color slides, a photo/catalog sheet needs to be included wit needs to be provided below on this particular inventory site: Roll/slide sheet # Frame/slot # Frame/slo	telephone 319-653-6584 lowa zip code 52353 road(s). t of a survey for which the Society is to be the the negatives/slides and the following Date Taken
organization Washington Historic Preservation Commission street & number City Hall – 215 E. Washington St city or town Washington state_ ADDITIONAL DOCUMENTATION (Submit the following items with the completed form) FOR ALL PROPERTIES 1. Map: showing the property's location in a town/city or township. 2. Site plan: showing position of buildings and structures on the site in relation to public 3. Photographs: representative black and white photos. If the photos are taken as part curator of the negatives or color slides, a photo/catalog sheet needs to be included with needs to be provided below on this particular inventory site: Roll/slide sheet # Frame/slot # Frame/s	telephone 319-653-6584 lowa zip code 52353 road(s). t of a survey for which the Society is to be the the negatives/slides and the following Date Taken Onter Taken Date Taken

Iowa Department of Cultural Affairs State Historical Society of Iowa

Iowa Site Inventory Form Continuation Sheet

Site Number	92-00539
Related District Number	92-00349

Page 1		
Dicharda Brothara Building	Washington	
Richards Brothers Building	Washington	
Name of Property	County	
106 West Main	Washington	
Address	City	
	•	

This form was prepared as part of a research/survey/nomination project in 2011-2012 funded by a HRDP grant from the State Historical Society of Iowa for the nomination of the Washington Downtown Historic District. The project was primarily structured to develop the nomination for the downtown, with additional research on each building documented on an Iowa Site Inventory form. The information below is taken from the table in the August 2012 draft of the nomination, with additional information documented on the property and photographs in the following sections.

Richards Brothers Building - 106 W. Main St - State #92-00539 - Map #19 \sim 1 contributing building (A and C) - 1872 - Italianate

Historic information:

7-1872 - Richards brothers (J.R. & L.C.) are excavating for their block on north side; 10-1872 - Aaron Hott – in Richard Bros fine new block on north side

1870s-1890s - Aaron Hott - stoves and tin shop, Hott & Son, 1897 - hardware store and tin shop

c.1900-c.1912 - T.J. Dempsey - lunch room and billiards, c.1913-c.1928 - G.E. Cook's Café and Bakery

1928-1940s - North Side Café (John Winga)

1950s-2006 - Winga's Café (John until 1976, John Jr until 2006)

2012 - vacant

Architectural information:

Height: 2 story Walls: brick

Storefront: 1962 - storefront remodel by M. Cach Glass Co (Cedar Rapids) - aqua panels, large glass

windows, aluminum canopy

Windows: 1/1 windows in original arch openings Architectural details: window hoods, bracketed cornice

Architect/Builder: - Modifications: -

7. Narrative Description

This two-story brick Italianate building faces W. Main Street and Central Park to the south. The storefront was remodeled per plans/permit of the M. Cach Glass Co from Cedar Rapids in 1962. It has aluminum framed windows and entry with aqua blue panels under the windows, along the sides of the entries, and across the top of the storefront. The second story has three tall arch windows, which originally had two-over-two-light double-hung sashes. Each window has a decorate stone hood with keystone and stone sill. The windows have been replaced with square windows, and the arch at the top has been infilled. The windows have non-original shutters. The building has a simple metal cornice supported by four evenly spaced brackets. The upstairs contains an apartment and the main floor is for commercial use. The north façade (facing the alley) is brick and concrete. The building has a one-story rear addition. Four windows have been infilled with concrete block. There is one door in the center.

Iowa Department of Cultural Affairs State Historical Society of Iowa

Iowa Site Inventory Form Continuation Sheet

Site Number _	92-00539
Related District Number	92-00349

Page 2		
Richards Brothers Building	Washington	
Name of Property	<u>Washington</u> County	
· · · · · · · · · · · · · · · · · · ·	and the second	
106 West Main	Washington	
Address	City	

8. Narrative Statement of Significance

Richards Brothers Building appears to contribute historically and architecturally to the Washington Downtown Historic District.

M.W. Lewis owned part of this lot when transfer books started to be kept. On May 8, 1869, he sold the east 22' (106) of Lot 7 to Robert Lewis. Robert Lewis then sold this property in July 1872 to J.R. and L.C. Richards. Both were involved with the early bank history of Washington, and J.R. Richards was cashier for the Washington National Bank in 1871. The *Washington Press* notes on July 24, 1872 that the Richards brothers are excavating for their block on the north side. On October 16, 1872, the newspaper reported that Aaron Hott was in Richard Brothers' fine block on the north side. Per the *Press* on September 27, 1871, Hott had his stove in Washington for 15 years, and he also had a first class tin shop. On January 20, 1876, L.C. transferred his interest to J.R, and then J.R. sold the property in February 1876 to R.T. Wilson. The 1885 Sanborn map lists the building as housing "stoves". The 1892 map lists a tin shop at the rear of the building. Hott & Son's apparently continued to operate here through this period.

On March 15, 1894, the property was sold to Thomas Dempsey. The Demsey family continued to own it through the 1940s. In 1897, it was listed as a hardware store, with the tin shop still located at the rear, and a barber shop listed on the second floor. An ad in the newspaper on May 1, 1900 notes T.J. Dempsey's lunch counter and billards on the north side. The 1902 Sanborn maps shows it as a lunch room, with billiards and a bowling alley in the rear. The 1910 city directory lists it as T.J. Dempsey's Lunch Room. Around 1913, G.E. Cook established his business here. The 1926 directory lists Cook's Cafe & Bakery at 106 W. Main.

John Winga Sr. opened for business as the North Side Café on April 18, 1928. North Side Cafe is listed here in the 1932, 1935, and 1941 directories. In 1935 it became lowa's first air-conditioned restaurant. By 1943, it was Winga's North Side Café, and by 1952, it became Winga's Cafe. John Winga operated the restaurant until 1976 when it was continued by his son. John Winga Jr. continued to operate the restaurant until June 30, 2006. At that time, it was lowa's oldest continuing family operated restaurant. The restaurant continues to operate under new owners on the north side.

Evening Journal, Progress Edition, October 1933 - North Side Café – John Winga – since April 19, 1928 – meals, short orders, ice cream, bakery goods, tobacco

Evening Journal – Centennial Celebration – August 1939 - page 71 – North Side Café – John Winga – since 1928 – 26 years ago restaurant here - G.E. Cook had restaurant – one of best for many years – then Hugh Dougall owned restaurant and maintained reputation – present owner bought in 1928 – air conditioned – private dining room for 36 – use for regular seating on Sunday lunch – new modern range

Washington Evening Journal, 60th Anniversary Edition, February 27, 1953, page 82 – "Washington is Served by Many Fine Restaurants" – John Winga – north side of square since 1928 – continue business of G.E. Cook in same location – air conditioned – only eating establishment on square – home of Washington Coffee Club –

Iowa Department of Cultural Affairs State Historical Society of Iowa

Iowa Site Inventory Form Continuation Sheet

Site Number _	92-00539
Related District Number	92-00349

Washington	
County	
Washington	
City	
	County Washington

listed by Duncan Hines as recommended stop for travelers – recently new floor covering – cup of coffee just inside door

Bicentennial Edition, *Evening Journal*, July 1, 1976, page 35 – Winga's Restaurant – north side – 48 years – photo (106 W. Main)

Bicentennial Edition, *Evening Journal*, July 1, 1976, page 126 – "Area diners enjoy much variety" – Winga's Café – 106 W. Main – family restaurant – home cooked meals, homemade sausage, corn meal mush, pies, chicken, steaks, and shrimp – other small cafes also

Souvenir History of Washington, Iowa 1989: page 10 – Winga's Restaurant – two generations – restaurant here since 1913 – John Winga, Sr. bought in 1928 – active until death in 1976 – John Winga Jr. continues

The building has been vacant since 2006.

9. Major Bibliographical References

City/Telephone Directories, Washington. Various publishers, various dates. Available at the Washington Public Library.

Deed Records, Transfer Books, Auditor's Office, Washington County Courthouse, Washington, Iowa.

Newspaper advertisements, various years/dates, on microfilm at Washington Public Library:

Washington Evening Journal

Washington Gazette

Washington Press

Patterson, Mary. Collection of historic images of Washington. Washington, IA.

Sanborn Map Company. "Washington, Iowa," Sanborn fire insurance maps. Pelham, NY: Sanborn Map Company, 1885, 1892, 1897, 1902, 1909, 1917, 1931, 1943.

Wagner, William (Des Moines architect). Photographs taken of downtown Washington in 1971. In collection of Washington Historical Society, Washington, Iowa.

Site Number <u>92-00539</u>
Related District Number <u>92-00349</u>

Richards Brothers Building

Name of Property

County

106 West Main

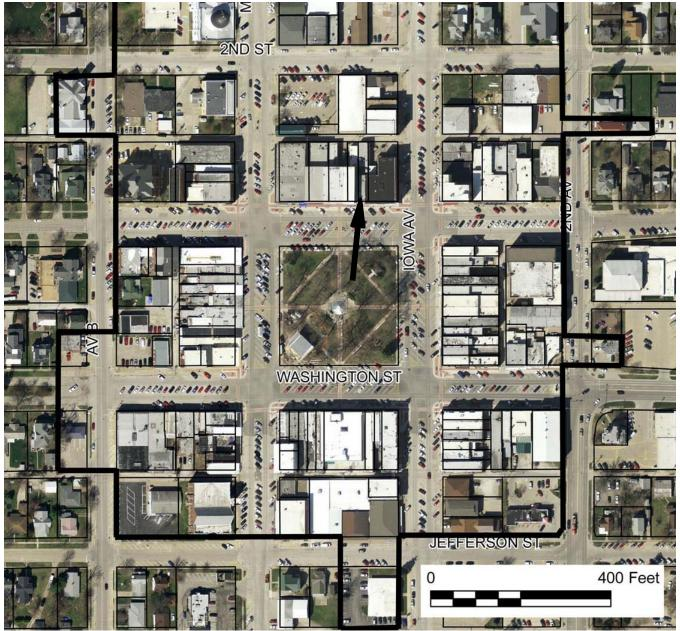
Address

Washington

Washington

City

Location map



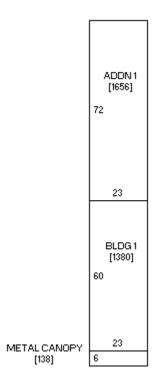
2009 aerial photograph (Washington County) – line indicates survey/research area boundary

Site Number 92-00539

Related District Number 92-00349

Page 5		
Richards Brothers Building	Washington	
Name of Property	County	
106 West Main	Washington	
Address	City	

Building plan (from assessor's website)



Site Number <u>92-00539</u>
Related District Number <u>92-00349</u>

Washington	
County	
Washington	
City	_
	County Washington


Historic images



North side of square in early 1900s (Patterson collection).

Site Number <u>92-00539</u>
Related District Number <u>92-00349</u>

Page 7		
Richards Brothers Building	Washington	
Name of Property	County	
106 West Main	Washington	
Address	City	



North side of square in early 1900s (Patterson collection)

Site Number 92-00539

Related District Number 92-00349

Page 8		
Richards Brothers Building	Washington	
Name of Property	County	
106 West Main	Washington	
Address	City	



North side of square in late 1930s (Patterson collection)

Site Number 92-00539

Related District Number 92-00349

Page 9

Richards Brothers Building Name of Property	Washington County	
106 West Main Address	Washington City	



Building in 1971 (Wagner 1971).

Site Number <u>92-00539</u>
Related District Number <u>92-00349</u>

Page 10

Richards Brothers Building Washington

Name of Property County

106 West Main Washington

Address City

Digital photographs



Photograph 92-00539-001 - South elevation, looking northeast (McCarley, September 20, 2011).

Site Number 92-00539

Related District Number 92-00349

Page 11

Richards Brothers Building

Name of Property

County

106 West Main

Address

Washington

City



Photograph 92-00539-002 - Detail of storefront, looking north-northeast (McCarley, September 20, 2011).