State Historical Society of Iowa (November 2005)	Relationship: 🗵	92-00508
	National Register Statu	us:(any that apply) \(\bigcup \) Listed \(\bigcup \) De-listed \(\bigcup \) NHL \(\bigcup \) DOE & Compliance (R&C) Number \(\bigcup_{===}^{\infty}\)
1. Name of Property		
historic name Washington Natio	nal Bank	
other names/site number	town Survey Map # DT- (	051
2. Location		
street & number 100 S. Iowa Av	enue enue	
city or town Washington		□ vicinity, county <u>Washington</u>
Legal Description: (If Rural) Towns	hip Name To	ownship No. Range No. Section Quarter of Quarter
(If Urban) Subdivision Origi	nal Plat Block(s) 12	2 Lot(s) Lot 2 - N 22'
3. State/Federal Agency Certific		-
<ul><li>4. National Park Service Certific</li><li>5. Classification</li></ul>	ation [Skip this Section	<u>n]</u>
Category of Property (Check only o	ne box) Number of Resc	ources within Property
🗵 building(s)	If Non-Eligible Pr	roperty If Eligible Property, enter number of:
☐ district ☐ site	Enter number of:	
☐ site	_ building sites	gs <u>1</u> <u>buildings</u> sites
☐ object	structu	
•	objects	
	_ Total	
Name of related project report or martitle	ultiple property study (Ent	ter "N/A" if the property is not part of a multiple property examination).  Historical Architectural Data Base Number
6. Function or Use		
Historic Functions (Enter categories	from instructions)	Current Functions (Enter categories from instructions)
02D02 Commerce / bank		02B04 Commerce / insurance office
7. Description		Matariala (5 )
Architectural Classification (Ente	r categories from instructions)	
06C: Classical Revival		foundation
		walls (visible material) <u>03 Terra cotta</u>
		roof
N (1 B 1 (1 (2))		other
	CONTINUATION SHEET	TS, WHICH MUST BE COMPLETED)
8. Statement of Significance Applicable National Register Criteri	a (Mark "x" representing your	opinion of eligibility after applying relevant National Register criteria)
✓ Yes ☐ No ☐ More Research Re		Property is associated with significant events.
☐ Yes ☒ No ☐ More Research Re	ecommended B	Property is associated with the lives of significant persons.
		Property yields significant information in archaelegy or history
res ino infore Research Re	Commended D	Property yields significant information in archeology or history.

County Washington Address 100 S. lowa Avenue City Washington	Site Number <u>92-00508</u> District Number 92-00349
City	District Number <u>92-00349</u>
for religious purposes.	A reconstructed building, object, or structure. A commemorative property. Less than 50 years of age or achieved significance within the past 50 years.
Areas of Significance (Enter categories from instructions)	Significant Dates
05: Commerce	Construction date 1913 ☐ check if circa or estimated date
02: Architecture	Other dates, including renovation
Significant Person (Complete if National Register Criterion B is marked above)	Architect/Builder  Architect
	Builder
Narrative Statement of Significance ( SEE CON	NTINUATION SHEETS, WHICH MUST BE COMPLETED)
9. Major Bibliographical References	
Bibliography See continuation sheet for citations of the books,	, articles, and other sources used in preparing this form
10. Geographic Data UTM References (OPTIONAL)	
Zone Easting Northing 1	Zone Easting Northing 2
3	4
See continuation sheet for additional UTM references of 11. Form Prepared By	r comments
name/title Mary Patterson, Chair	Rebecca L. McCarley, consultant, Davenport
organization <u>Washington Historic Preservation Comm</u>	nission date <u>May</u> 7, 2012
street & number City Hall – 215 E. Washington St	telephone <u>319-653-6584</u>
city or town Washington	state <u>lowa</u> zip code <u>52353</u>
ADDITIONAL DOCUMENTATION (Submit the following in	tems with the completed form)
curator of the negatives or color slides, a photo/catalog s needs to be provided below on this particular inventory s  Roll/slide sheet # Fra Roll/slide sheet # Fra Roll/slide sheet # Fra See continuation sheet or attached photo & slide cata Photos/illustrations without negatives are also in this s  FOR CERTAIN KINDS OF PROPERTIES, INCLUDE 1	on the site in relation to public road(s).  If the photos are taken as part of a survey for which the Society is to be sheet needs to be included with the negatives/slides and the following site:  ame/slot # Date Taken Date Tak
Comments:	
Evaluated by (name/title):	Date:

## Iowa Site Inventory Form Continuation Sheet

Site Number	92-00508
Related District Number	92-00349

Washington	
County	
Washington	
City	
	County Washington

This form was prepared as part of a research/survey/nomination project in 2011-2012 funded by a HRDP grant from the State Historical Society of Iowa for the nomination of the Washington Downtown Historic District. The project was primarily structured to develop the nomination for the downtown, with additional research on each building documented on an Iowa Site Inventory form. The information below is taken from the table in the August 2012 draft of the nomination, with additional information documented on the property and photographs in the following sections.

**Washington National Bank** - **100 S. Iowa Avenue -** State #92-00508 - Map #71 ~ 1 contributing building (A and C) - 1912-13 - Classical Revival

Historic information:

1871 - Washington National Bank built Italianate building with stone façade

1890 - rear addition constructed for office at rear of bank

1912 - construction of Washington National Bank - \$18,000 - here until c.1926 - moved to larger bank building to north

basement - barber shop, 1940s-50s - Globe Barber Shop, 1964 - Don's Barber Shop

2nd story - insurance offices - Lemley & Yard (1927-1930s), Farmers Mutual (1930s); governmental ag office in 1950s - Production Marketing Association (PMA), Agricultural Stabilization and Conservation

rear - 107 E. Main: Wilson & Wilson law office (1910s-1930s), Carlton C. Wilson, lawyer (1940s-60s)

rear - 109 E. Main: Drs. H.C. and J.C. Hull (1910), Dr. Henry C. Hull (1920s-1940s), Dr. Wendell Shaffer (1950s), Brewer Insurance (1960s)

2012 - Vittetoe Insurance Inc., investment company in rear

Architectural information:

Height: 2 story Walls: brick

Storefront: entry at right with large window to left

Windows: 1/1 windows

Architectural details: white terra cotta cladding with Classical details

Architect/Builder: -

Modifications: Historic: c.1890 - rear addition constructed on 1871 bank building; 1913 - bank rebuilt/remodeled with terra cotta exterior; Non-historic: c.2000 - rear addition clad in stucco

### 7. Narrative Description

This is a two story commercial building located on the southeast corner of the intersection of S. Iowa and E. Main, facing S. Iowa and Central Park to the west. There are large white terra cotta tiles cladding the building, including a storefront cornice, continuous band of molding below the second story window sills, and cornice composed of a row of circles below terra cotta brackets with a parapet at the top. The primary entrance is located on the right side of the west facade, and it has a modern glass and aluminum door with a sidelight on the right. Four concrete steps with a metal pipe railing lead from left to right from the sidewalk to the entrance. Large windows are located to the left of the main entry, not the full height of typical retail storefront windows, indicating the building's original function as a bank. The second story has three one-over-one-light double-hung windows, trimmed in terra cotta detail.

## Iowa Site Inventory Form Continuation Sheet

Site Number	92-00508
Related District Number	92-00349

Page 2		
Washington National Bank	Washington	
Name of Property	County	
100 S. Iowa Avenue	Washington	
Address	City	

The north elevation facing E. Main Street has a secondary entrance at the far east end with an older glass and wood door and a transom. Three stone steps lead directly from the sidewalk to the entry, and are framed by low walls. There is a stairway to the basement, which has a metal railing. The basement portion of the north facade has two one-over-one-light double-hung windows to the right of the wood entry door. The steps to the basement are concrete. The first story has five window openings covered with metal, a section of wall with no openings, and then three more window openings. Two are covered with metal and the third is infilled with terra cotta tile which matches the building. The second story of the north facade has a one-over-one-light double-hung window above each of the first story windows, a group of five and a group of three. The second story of the rear (east) of the building is visible above the rear one-story section, and it is clad with metal.

The one-story rear section was built in 1890, and it appears that perhaps it was not rebuilt/reclad in 1913 with the remainder of the bank. This section of the building was remodeled around 2000 when the two office suites were combined into one. The entry door to the east office was closed, as were the windows on that half of the building, and the addition was covered with stucco. The current entry, a glass and aluminum door, is slightly to the right of center. The facade has an expanse of wall with no openings to the left, then a one over one double hung window, the entry door, three more one over one double hung windows. The east facade, on the alley, has three one over one double hung windows. All the windows are newer replacement windows, and all the openings have gently rounded tops.

### 8. Narrative Statement of Significance

The Washington National Bank appears to contribute historically and architecturally to the Downtown Washington Historic District. The white terra cotta facade is significant architecturally within the district, as well as likely individually significant.

J.D. Treblecock transferred ownership of the north 22' of Lot 2 to Farmers & Merchants Bank in July 1869. The *Washington Press* published a "sketch" of Washington on September 27, 1871 which described the city, population and society, business, and manufacturing, churches, and railroads in addition to providing a number of profiles for individuals and individual businesses. In the sketch, publisher Howard Burrell says of the Washington National Bank, "This is a continuation of the old Farmers' & Merchants' Bank which was established in 1867. This institution continued until July 1871, when the Washington National Bank was organized ... Their building, into which the the bank has just moved, is the best appearing one in the place." Burrell writes in 1909 that a private bank was reorganized as Farmers' and Merchants' Bank of Washington on June 11, 1867, operating in the "yellow brick" building diagonal from the southwest corner of the square. A.W. Chilcote took over as president in July 1870, and the board decided to reorganized as a national bank in December. Thus, Washington National Bank was started with \$50,000 capital and A.W. Chilcote as president (Burrell 1909, Vol. 1: 372). The two-story bank with full basement was built at the northeast corner of the square in January 1871, measuring 20 by 70 feet. It had a dressed white stone front, and the bank

## Iowa Site Inventory Form Continuation Sheet

Site Number	92-00508
Related District Number	92-00349

Page 3		
Washington National Bank	Washington	
Name of Property	County	
100 S. Iowa Avenue	Washington	
Address	City	

occupied the first story (*History of Washington County* 1880: 552-53). Historic photographs show an Italianate building with a stone facade with pilasters and elaborate metal cornice. The 1885 Sanborn map shows Washington National Bank at 100 S. Iowa, with "printing" on the second story. In 1890, H. Shrader built an addition to Washington National Bank (*Washington Press, December* 30, 1890). The 1892 and 1897 Sanborn maps show the bank with "printing" on the second story and a one-story office addition to the rear with two offices at 105 and 109 E. Main Street. The 1902 and 1909 Sanborn maps show the bank at the corner and two offices facing Main at the rear.

The \$18,000 construction project for Washington National Bank was listed among the other construction projects began in 1912 in the *Evening Journal* on April 26, 1913 (page 1). An article in the Washington Journal on February 10, 1913, headlines "National Bank Is In New Home Today". The article describes the interior remodeling, and then also says, "The building, which is practically new, was begun last May, with the expectation that it would be ready for use by the first of November. There way (sic) delay in finishing the building itself ..." An ad with a photo of the new building appeared on page 24 of the April 26 newspaper, and officers at this time were A.H. Wallace, president; William A. Cook, vice president; and W.F. Wilson, cashier. By 1926, Washington National Bank moved across the street to the former five-story F&M bank at 102 N. Iowa, and officers were C.C. Cunningham, president; M.W. Bailey, vice president; W.A. Anderson, vice president; H.B. Knight, cashier. The property was transferred to C.C. Wilson, trustee, in February 1926, likely associated with this move.

Through this period, additional businesses operated in the building and in the one story rear addition. A barber shop operated in the basement through the first half of the 20th century. In 1910 George Barber Shop is listed in the basement. Palmgren Tailor Shop is listed on the second story in 1910. The second story offices appear accessed from Main, with 103 1/2 Main listed as the address for attorneys Lemley & Dempsey in 1924 and Lemley & Yard Insurance in 1927, 1932, and 1935. Farmers Mutual Insurance Association is also listed with a second story office here in 1932 and 1935. By 1932, Washington Cafe opening in the main space of the former bank building. In 1941, Washington County Agricultural Conservation is listed at 100 S. Iowa. At the rear of the two-story bank portion was Kelly Confectionary (103 E. Main). In 1910, Wilson & Wilson Law Office was listed at 105 E. Main, with Drs. H.C. and J.C. Hull at 107 E. Main. Wilson & Wilson were then listed as 105-107 E. Main in 1918 to the 1930s, with a 105-107 listing in 1935. By 1941, the practice became that of Carlton C. Wilson, who continued to be listed at 107 E. Main through at least 1964. Likewise, Dr. Henry C. Hull shifted his address from 107 in 1910 to 109 E. Main, and he is listed here until the 1940s.

In December 1943, bank trustee C.C. Wilson transferred this building at 100 S. Iowa to Farmers Mutual Insurance Association, who remained here into the 1990s. They appear to have moved into the main first story space and are listed at 100 S. Iowa in directories in the 1950s and 1964. The county agricultural office appears to have moved to the second story, with Production Marketing Administration listed here in 1952 and Agricultural Stabilization & Conservation listed here in 1956. The Globe Barber Shop operated in the basement in the 1940s and 1950s. In 1964, Don's Barber Shop and the Artistic Beauty Salon are also listed at 100 S. Iowa, likely in the basement barber shop. The rear section at

## Iowa Site Inventory Form Continuation Sheet

Site Number	92-00508
Related District Number	92-00349

Washington	
County	
Washington	
City	
	County Washington

105 E. Main listed McFarlane Insurance Agency in the 1950s and 1960s. Carlton C. Wilson, attorney, continued to operate from 107 E. Main. In the 109 section, Dr. Wendell Shaffer is listed here in the 1950s, with Brewer Insurance here by 1964.

In May 1995, Farmers Mutual Insurance Association purchased the adjacent building at 102 S. Main. They sold the corner building in 2001, having moved to this location. Vittetoe Insurance Inc. currently operates at 100 S. Iowa, with offices in the rear one-story section at 109 E. Main Street.

### 9. Major Bibliographical References

City/Telephone Directories, Washington. Various publishers, various dates. Available at the Washington Public Library.

Deed Records, Transfer Books, Auditor's Office, Washington County Courthouse, Washington, Iowa.

Newspaper advertisements, various years/dates, on microfilm at Washington Public Library:

Washington Evening Journal Washington Gazette Washington Press

Fisher, Kathy, *In the Beginning, There Was the Land,* 1978. - photo of parade with Washington National Bank in the background, dated 1918

Patterson, Mary. Collection of historic images of Washington. Washington, IA.

Sanborn Map Company. "Washington, Iowa," Sanborn fire insurance maps. Pelham, NY: Sanborn Map Company, 1885, 1892, 1897, 1902, 1909, 1917, 1931, 1943.

Wagner, William (Des Moines architect). Photographs taken of downtown Washington in 1971. In collection of Washington Historical Society, Washington, Iowa.

Site Number 92-00508

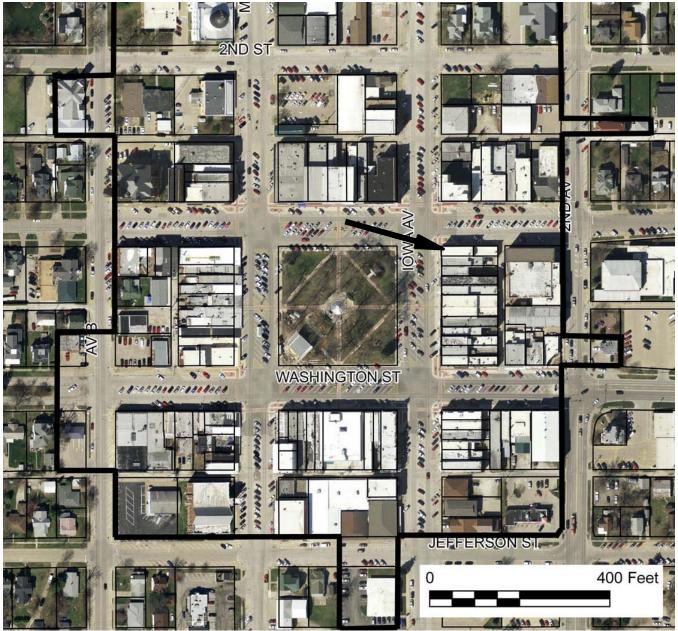
Related District Number 92-00349

Page 5

Washington National Bank
Name of Property
County

100 S. Iowa Avenue
Address
City

### **Location map**

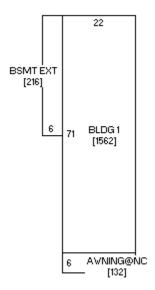


2009 aerial photograph (Washington County) – line indicates survey/research area boundary

Site Number <u>92-00508</u>
Related District Number <u>92-00349</u>

Page 6	
Washington National Bank	Washington
Name of Property	County
_ 100 S. Iowa Avenue	Washington
Address	City

### **Building plan (from assessor's website)**



Site Number <u>92-00508</u> Related District Number 92-00349

Page 7		
_ Washington National Bank	Washington	
Name of Property	County	
, •	·	
100 S. Iowa Avenue	Washington	
Address	City	
	,	

### **Historic images**



East side of square in the 1910s (Patterson collection)

Site Number <u>92-00508</u>
Related District Number <u>92-00349</u>

Page 8

Washington National Bank
Name of Property
County

100 S. Iowa Avenue
Address
City



Sketch of new Washington National Bank in *Evening Journal*, April 26, 1913, p24

Site Number 92-00508

Related District Number 92-00349

Page 9		
Washington National Bank	Washington	
Name of Property	County	
100 S. Iowa Avenue	Washington	
Address	City	



East side of square in late 1930s (Patterson collection)

Site Number <u>92-00508</u>
Related District Number <u>92-00349</u>

Page 10

Washington National Bank	Washington
Name of Property	County
100 S. Iowa Avenue	Washington
Address	City



Building in 1971 (Wagner 1971)



Collage of photographs of north side of building in 1971 (Wagner 1971)

Site Number 92-00508

Related District Number 92-00349

Page 11		
_ Washington National Bank	Washington	
Name of Property	County	
100 C. Jourg Avanua	Mashington	
100 S. Iowa Avenue	Washington	
Address	City	

### **Digital photographs**



Photograph 92-00508-001 - North and west elevations, looking southeast (McCarley, September 20, 2011)


Site Number 92-00508

Related District Number 92-00349

Page 12

Washington National Bank
Name of Property
County

100 S. Iowa Avenue
Washington
City



Photograph 92-00508-002 - Detail on west elevation, looking east (McCarley, September 20, 2011)

Site Number 92-00508

Related District Number 92-00349

Page 13

Washington National Bank Name of Property	Washington County
100 S. Iowa Avenue	Washington
Address	City



Photograph 92-00508-003 - North elevation, looking southwest (McCarley, September 20, 2011)

Site Number 92-00508

Related District Number 92-00349

Page 14

Washington National Bank
Name of Property
County

100 S. Iowa Avenue
Address
City



Photograph 92-00508-004 - East and north elevations of rear section, looking southwest (McCarley, September 20, 2011)