Site Inventory Form ⊠ New □ Supplemental State Inventory No. <u>92-00579</u> □ Part of a district with known boundaries (enter inventory no.) State Historical Society of Iowa Relationship: Contributing Noncontributing (November 2005) Contributes to a potential district with yet unknown boundaries National Register Status: (any that apply) \Box Listed \Box De-listed \Box NHL \Box DOE 9-Digit SHPO Review & Compliance (R&C) Number _____ Non-Extant (enter year) 1. Name of Property historic name First Baptist Church other names/site number <u>Downtown Survey Map # DT- 115</u> 2. Location street & number 122 East Second St. vicinity, county <u>Washingt</u> city or town <u>Washington</u> Legal Description: (If Rural) Township Name Township No. Range No. Section Quarter of Quarter (If Urban) Subdivision Original Plat Block(s) 2 Lot(s) 7 & 8 3. State/Federal Agency Certification [Skip this Section] 4. National Park Service Certification [Skip this Section] 5. Classification Category of Property (Check only one box) Number of Resources within Property \boxtimes building(s) If Non-Eligible Property If Eligible Property, enter number of: district Enter number of: Contributing Noncontributing site 1 buildings buildings structure sites sites □ object structures structures objects objects 1 Total Total Name of related project report or multiple property study (Enter "N/A" if the property is not part of a multiple property examination). Historical Architectural Data Base Number Title 6. Function or Use Current Functions (Enter categories from instructions) **Historic Functions** (Enter categories from instructions) 06A01 Church 06A01 Church 7. Description Architectural Classification (Enter categories from instructions) **Materials** (Enter categories from instructions) 09G04 Church Side Steeple (corner tower) foundation 04 Stone walls (visible material) <u>15B Vinyl Siding</u> 08A Asphalt Shingle roof other **Narrative Description** (SEE CONTINUATION SHEETS, WHICH MUST BE COMPLETED) 8. Statement of Significance Applicable National Register Criteria (Mark "x" representing your opinion of eligibility after applying relevant National Register criteria) ☐ Yes ⊠ No ☐ More Research Recommended Property is associated with significant events. А Yes No More Research Recommended В Property is associated with the lives of significant persons. ☐ Yes ⊠ No ☐ More Research Recommended С Property has distinctive architectural characteristics. ☐ Yes ☐ No ☐ More Research Recommended D Property yields significant information in archeology or history.

County <u>Washington</u> Address <u>122 E. Second St</u> City <u>Washington</u>	Site Number <u>92-00579</u> District Number
for religious purposes.	A reconstructed building, object, or structure. A commemorative property. Less than 50 years of age or achieved significance within the past 50 years.
Areas of Significance (Enter categories from instructions)	Significant Dates Construction date <u>1871</u> Check if circa or estimated date Other dates, including renovation <u>1912, 1990s</u>
Significant Person (Complete if National Register Criterion B is marked above)	Architect/Builder Architect
	Builder
Narrative Statement of Significance (X SEE CC	ONTINUATION SHEETS, WHICH MUST BE COMPLETED)
9. Major Bibliographical References	
Bibliography See continuation sheet for citations of the books	s, articles, and other sources used in preparing this form
10. Geographic Data	
UTM References (OPTIONAL) Zone Easting Northing	Zone Easting Northing
1	2
3	4
See continuation sheet for additional UTM references	or comments
11. Form Prepared By	
	Debased McCarles and Hart Devenue
name/title <u>Michael Kramme & Carol Ray, commissio</u>	n members Rebecca L. McCarley, consultant, Davenport
organization <u>Washington Historic Preservation Com</u>	mission date November 2, 2012
street & number City Hall – 215 E. Washington St	telephone <u>319-653-6584</u>
city or town Washington	state <u>lowa</u> zip code <u>52353</u>
ADDITIONAL DOCUMENTATION (Submit the following	items with the completed form)
 FOR ALL PROPERTIES Map: showing the property's location in a town/city or to Site plan: showing position of buildings and structures of Photographs: representative black and white photos. curator of the negatives or color slides, a photo/catalog needs to be provided below on this particular inventory in Roll/slide sheet #	bownship. on the site in relation to public road(s). If the photos are taken as part of a survey for which the Society is to be sheet needs to be included with the negatives/slides and the following site: 'ame/slot # Date Taken 'and g sheet for list of photo roll or slide entries. site inventory file. THE FOLLOWING AS WELL Down or estimated year built, and contributing or noncontributing status) 'n of drawing a typical middle bent of the barn. ration along one side. 'nts along with the barn's exterior dimensions in feet. y Below This Line
Concur with above survey opinion on National Register	er eligibility: \Box Yes \Box No \Box More Research Recommended
☐ This is a locally designated property or part of a lo	
Comments:	

Evaluated by (name/title):

Date:

Page 1

Iowa Site Inventory Form Continuation Sheet

Site Number <u>92-00579</u>

Related District Number

First Baptist Church	Washington
Name of Property	County
122 East Second St.	Washington
Address	City

This form was prepared as part of a research/survey/nomination project in 2011-2012 funded by a HRDP grant from the State Historical Society of Iowa for the nomination of the Washington Downtown Historic District. The project was primarily structured to develop the nomination for the downtown, with additional research on each building documented on an Iowa Site Inventory form.

First Baptist Church - 122 E. Second St - State #92-00579 - 1871, 1912 - church - corner tower Historic information:

1851 - original church built, 1871 - new First Baptist Church built - incorporate old into rear of building

1899 - interior of church remodeled - pulpit moved from north to west

1912 - large addition replaced original church incorporated into building on north - Sunday School rooms, basement, assembly room - church also remodeled

1925 - church remodeled - spire removed and changed tower

1930s-2010s - First Baptist Church

2012 - First Baptist Church

Architectural information:

Height: church - 1 story

Walls: church - frame - clad in vinyl

Architectural details: corner square tower, stained glass windows, small square sections

Modifications: Historic: 1912 - remodeled and new rear addition; Non-historic: 1990s - clad in vinyl siding

7. Narrative Description

The First Baptist Church is clad vinyl siding with a synthetic stone on the stone foundation. Although it is currently covered in vinyl siding, it maintains its historic shape and features. It appears that the original church was a rectangle, which has been expanded with various features and additions. The square corner tower sits at southeast corner of the church, with the main entry in the base. The spire was removed historically during a remodeling project. It has circular windows on the south and east sides, and an arch double-hung window on the first story of the east side. The south gable end of the church facing 2nd Street has a Palladian stained glass window with four small square windows under it. A small section protrudes at the west end, with an arch stained glass window. The east side of the church facing 2nd Avenue has a center Palladian stained glass window, and a tall arch stained glass window to either side. The 1912 gable-roof Sunday School addition at the north end has an entry from the east side. It has four double-hung windows on the first story and five double-hung arch windows on the second story. The west side faces a side parking lot. It has an side addition from the reorientation of the interior of the church historically. The gable-roof Sunday School addition at the north end is also exposed on this side with similar windows on both stories. A more recent gable-roof entry vestibule and gathering space has been built between these two sections. The north side is the side of the Sunday School addition, and it has five double-hung windows on the first story and six double-hung windows on the second story. A clipped gable roof dormer has a semi-circular arch window.

Site Number <u>92-00579</u>

Related District Number

Page 2		
First Baptist Church	Washington	
Name of Property	County	
122 East Second St.	Washington	
Address	City	

8. Narrative Statement of Significance

Though the overall form of the First Baptist Church remains clearly discernible, the historic materials and details of the exterior have been obscured by the vinyl siding on the walls and permastone on the foundation. Thus, the church does not appear to retain sufficient integrity to contribute to the Washington Downtown Historic District, and it has been removed from the district boundary as it falls on a corner. If the cladding were to be removed, the church should be re-evaluated for contributing status, with the historic district boundary amended to include the church if found to be contributing.

The Baptist Church was organized in 1841, with the first building constructed in 1850-1851. It was a frame building, 26 by 36, with a cupola added around 1857. This building was located on this site and is incorporated into the current building. The building was moved to the north part of the lot in 1871 when a new large auditorium was constructed for First Baptist Church, with the older building used for Sunday School rooms. The church was dedicated on December 24, 1871 at a cost of \$7,000. The 1885 Sanborn map shows a rectangular church with a rectangular rear section. The building has a square tower on the southeast corner. The footprint appears refined on the 1892 map, with then the same footprint on the 1897 map. In 1899, the auditorium portion was remodeled, moving the pulpit, choir loft, and bapistry from the north to west side. The 1902 Sanborn map shows a small addition on the west side and L-shaped addition on the northwest corner associated with this remodeling. The floor was also changed from level to sloped and new pews and organ were installed. The 1909 Sanborn map shows basically the same footprint. A photograph of the church appears in Burrell's 1909 history of Washington County on page 257 (*History of Washington County, Iowa* 1880: 562; *Portrait and Biographical Album of Washington County* 1887: 671; Burrell 1909, Vol. 1: 247; "Baptists Organized Their Church Here 98 Years Ago," Centennial Edition, *Evening Journal*, August 1939, 78).

The First Baptist Church underwent a substantial remodel in 1912. The earlier Sunday School portion to the north was demolished, and a new one-story building constructed for this purpose with a full basement with spacious dining room and kitchen. The new portions of the church were clad in stucco. Sunday School rooms were also added under the church auditorium by excavating. A new baptistry was installed, and the main entry was remodeled. The work totaled \$8,500 ("Baptists Organized Their Church Here 98 Years Ago," Centennial Edition, *Evening Journal*, August 1939, 78; "Building in 1912," *Evening Journal*, April 26, 1913, 1). In 1925, the corner spire was removed, with a corner tower left in its place.

A photograph of the building appeared in the 25th anniversary edition, *Evening Journal*, April 3, 1926, page 35 (B). The 1931 Sanborn map shows the same footprint as the 1917 map, with the rear section noted at two stories. No changes are then noted on the 1943 map. First Baptist Church continued to operate here through the 1950s, 1960s, and 1970s. By 1989, the area to the west and north were used for parking (*Souvenir History of Washington, Iowa* 1989: page 19). First Baptist Church continues to use the building today.

Site Number <u>92-00579</u>

Related District Number

Washington	
County	
Washington	
City	
-	County Washington

9. Major Bibliographical References

City/Telephone Directories, Washington. Various publishers, various dates. Available at the Washington Public Library.

Deed Records, Transfer Books, Auditor's Office, Washington County Courthouse, Washington, Iowa.

Newspaper advertisements, various years/dates, on microfilm at Washington Public Library: Washington Evening Journal Washington Gazette Washington Press

Sanborn Map Company. "Washington, Iowa," Sanborn fire insurance maps. Pelham, NY: Sanborn Map Company, 1885, 1892, 1897, 1902, 1909, 1917, 1931, 1943.

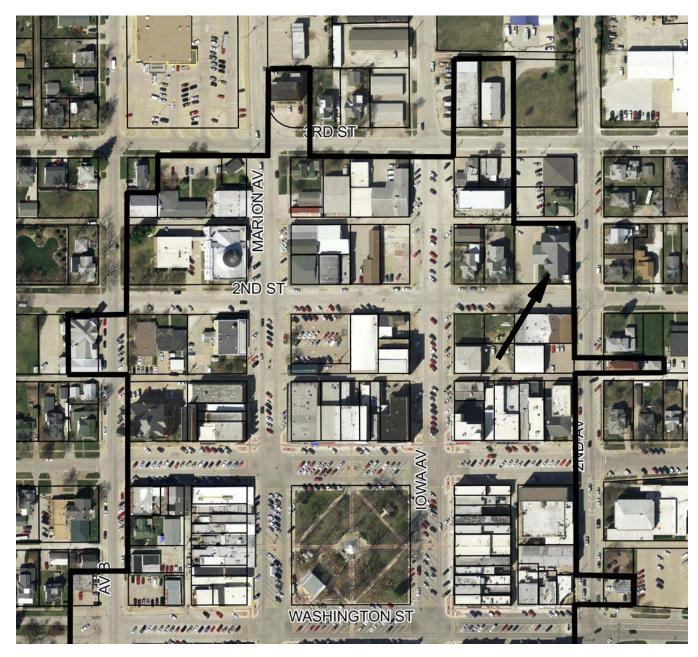
Page 4

Site Number <u>92-00579</u>

Related District Number

First Baptist Church Washington Name of Property County 122 East Second St. Washington Address City

Location map



2009 aerial photograph (Washington County) – line indicates survey/research area boundary

Page 5

Site	Number	92-00579
0.00	110111001	

Related District Number

First Baptist Church	Washington	
Name of Property	County	
122 East Second St.	Washington	
Address	City	

Building plan (from assessor's website)



Page 6

First Baptist Church

Name of Property
<u>122 East Second St.</u>

Address

Site Number 92-00579


Related District Number

Washington

County

Washington City

Historic images



This is an old picture of the Washington Baptist church, showing how it looked before being remodeled and enlarged.

Church prior to 1912 addition (*Evening Journal*, August 1939, p78)

Page 7

First Baptist Church Name of Property


122 East Second St. Address

Site Number <u>92-00579</u>

Related District Number

Washington County

Washington City



Evening Journal, April 26, 1913, p19

Page 8

|--|

Related District Number

Washington County

<u>122 East Second St.</u> Address

First Baptist Church

Name of Property

Washington City



Evening Journal, July 1, 1976, p152

Site Number <u>92-00579</u>

Related District Number

Page 9		
First Baptist Church	Washington	
Name of Property	County	
122 East Second St.	Washington	
Address	City	

Digital photographs



Photograph 92-00579-001 - South and east elevations, looking northwest (McCarley, September 20, 2011)

<u>Page 10</u>

Site Number <u>92-00579</u>

Related District Number

-	
First Baptist Church	Washington
Name of Property	County
122 Fact Second St	Weshington
122 East Second St.	Washington
Address	City



Photograph 92-00579-002 - South elevation, looking north (McCarley, September 20, 2011)

Page 11

Site	Number	92-00579

Related District Number

First Baptist Church	Washington
Name of Property	County
122 East Second St.	Washington
Address	City



Photograph 92-00579-003 - East elevation, looking west (McCarley, September 20, 2011)

Page 12

Site Number <u>92-00579</u>

Related District Number



Photograph 92-00579-004 - Detail of window on east elevation, looking west (McCarley, September 20, 2011)

Page 13

Site Number <u>92-00579</u>

Related District Number

-	
First Baptist Church	Washington
Name of Property	County
122 East Second St.	Washington
Address	City



Photograph 92-00579-005 - West and south elevations, looking northeast (McCarley, September 20, 2011)

Page 14

Site Number <u>92-00579</u>

Related District Number

First Baptist Church	Washington
Name of Property	County
122 East Second St.	Washington
Address	City



Photograph 92-00579-006 - North elevation, looking south (McCarley, September 20, 2011)

Page 15

Site Number <u>92-00579</u>

Related District Number

First Baptist Church	Washington	
Name of Property	County	
Name of Froperty	County	
122 East Second St.	Washington	
Address	City	



Photograph 92-00579-007 - North and west elevations, looking southeast (McCarley, September 20, 2011)