Site Inventory Form State Historical Society of Iowa (November 2005) State Inventory No. 92-00568

⊠ New □ Supplemental

 Part of a district with known boundaries (enter inventory no.) <u>92-00349</u> Relationship: □ Contributing □ Noncontributing

 □ Contributes to a potential district with yet unknown boundaries

 National Register Status:(any that apply) □ Listed □ De-listed □ NHL □ DOE

 9-Digit SHPO Review & Compliance (R&C) Number \_\_\_\_\_

 ⊠ Non-Extant (enter year) <u>2011</u>

#### 1. Name of Property

historic name Commercial Building other names/site number \_\_\_\_\_ Downtown Survey Map # DT- 027 2. Location street & number 207-209 S. Marion Avenue vicinity, county <u>Washington</u> city or town Washington Legal Description: (If Rural) Township Name Township No. Range No. Section Quarter of Quarter (If Urban) Subdivision Original Plat Block(s) 17 Lot(s) 1 – roughly S 40' of N 72' (parcels C and D) 3. State/Federal Agency Certification [Skip this Section] 4. National Park Service Certification [Skip this Section] 5. Classification Category of Property (Check only one box) Number of Resources within Property  $\boxtimes$  building(s) If Non-Eligible Property If Eligible Property. enter number of: district Enter number of: Contributing Noncontributing site buildings buildings □ structure sites sites object structures structures objects objects Total Total

Name of related project report or multiple property study (Enter "N/A" if the property is not part of a multiple property examination). *Title Historical Architectural Data Base Number* 

6. Function or Use			
Historic Functions (Enter categories from instructions)		Current Functions (Ent	er categories from instructions)
02 Commerce / harness		99 Other – DEMO	
02E11 Commerce / grocery			
02A05 Commerce / newspaper			
7. Description			
Architectural Classification (Enter categories from inst	ructions	) Materials (Enter categories	s from instructions)
09F05: Commercial / brick front		foundation	
		walls (visible material)	03 Brick - DEMO
		roof	
		other	
Narrative Description ( SEE CONTINUATION	I SHEE	ETS, WHICH MUST BE CON	/IPLETED)
8. Statement of Significance			
Applicable National Register Criteria (Mark "x" represent	ting your	opinion of eligibility after applying r	relevant National Register criteria)
□ Yes ⊠ No □ More Research Recommended	Α	Property is associated with sig	gnificant events.
$\Box$ Yes $oxtimes$ No $\Box$ More Research Recommended	В	Property is associated with the	e lives of significant persons.
□ Yes ⊠ No □ More Research Recommended	С	Property has distinctive archit	ectural characteristics.
Yes No More Research Recommended	D	Property vields significant info	ormation in archeology or history.

Criteria Considerations  Criteria Considerations  Avende by a religious institution or used  F A commemorative property.  B Removed from its original location.  B Acchiece or grave.  Significance (Enter categories from instructions)  Significant Person  Complete if National Register Criterion B is marked above  Significant Person  Complete if National Register Criterion B is marked above  Significant References  Bibliographical References  Bibliographical References  Bibliographical References  Bibliographical References  Comments  Comments  Complete if National Register Criterion B is marked above  Comments  Complete if National Register Criterion B is marked above  Comments  Complete if National Register Criterion B is marked above  Comments  Complete if National Register Criterion B is marked above  Comments  Complete if National Register Criterion B is marked above  Comments  Complete if National Register Criterion B is marked above  Comments  Complete if National Register Criterion B is marked above  Comments  Narrative Statement of Significance (X EEE CONTINUATION SHEETS, WHICH MUST BE COMPLETED)  Market Statement of Significance (X EEE CONTINUATION SHEETS, WHICH MUST BE COMPLETED)  Market Statement of Significance (X EEE CONTINUATION SHEETS, WHICH MUST BE COMPLETED)  Comments  Comments Comments  C	County <u>Washington</u> Address <u>209 S. Marion Avenue</u>	_ Site Number <u>92-00568</u> District Number 92-00349
A owned by a religious institution or used for file double purposes. A censerved from its original location. Significance (Enter categories from instructors) Significant Person Complete If National Register Oriterion B is marked above) Architect/Builder Architect/B		
Construction date       1368       XI check if circa or estimated date         Significant Person       Architect/Builder         Complete if National Register Criterion B is marked above)       Architect/Builder         Architect       Builder         Name of Bibliographical References       Builder         Name of Bibliographical References       Builder         Ibiliographic Data       Construction date         Off References       Construction date         See continuation sheet for clations of the books, articles, and other sources used in preparing this form         10. Geographic Data         UTM References       Construction date	for religious purposes.Image: FA commemorative property.Image: BRemoved from its original location.Image: GLess than 50 years of age or action.Image: CA birthplace or grave.50 years.	
(Complete if National Register Criterion B is marked above)       Architect         Builder         Narrative Statement of Significance (⊠ SEE CONTINUATION SHEETS, WHICH MUST BE COMPLETED)         9. Major Bibliographical References         Bibliographic Sea continuation sheet for citations of the books, articles, and other sources used in preparing this form         10. Geographic Data         UTM References (OPTIONAL)         2         2         2         2         2         2         2         2         2         2         2         2         2         2         2         2         2         3	Construction date	
Narrative Statement of Significance (⊠ SEE CONTINUATION SHEETS, WHICH MUST BE COMPLETED)         9. Major Bibliographical References         Bibliography       See continuation sheet for citations of the books, articles, and other sources used in preparing this form         10. Geographic Data	0	
9. Major Bibliographical References         Bibliography       Dise continuation sheet for citations of the books, articles, and other sources used in preparing this form         10. Geographic Data         UTM References (OPTIONAL)         Zone       Easting       Northing         3	Builder	
9. Major Bibliographical References         Bibliography       Dise continuation sheet for citations of the books, articles, and other sources used in preparing this form         10. Geographic Data         UTM References (OPTIONAL)	Narrative Statement of Significance (SEE CONTINUATION SHEETS, WHIC	CH MUST BE COMPLETED)
10. Geographic Data         UTM References (OPTIONAL)         Zone       Easting       Northing         2	9. Major Bibliographical References	,
UTM References (0PTIONAL)       Northing       Zone       Easting       Northing         Zone       Easting       Northing       2		reparing this form
Zone       Easting       Northing       2       easting       Northing         1       2       4		
3		Northing
11. Form Prepared By         name/titleBarb Swift - volunteer       Rebecca L. McCarley, consultant, Davenport.         organizationWashington Historic Preservation Commission		
name/title       Barb Swift - volunteer       Rebecca L. McCarley, consultant, Davenport,         organization       Washington Historic Preservation Commission       date       4-9-2012         street & number       City Hall – 215 E. Washington St       telephone       319-653-6584         city or town       Washington       state       lowa       zip code       52353         ADDITIONAL DOCUMENTATION (Submit the following items with the completed form)       FOR ALL PROPERTIES         1       Map: showing the property's location in a town/city or township.       2.         2.       Site plan: showing the property's location in a town/city or township.       2.         3.       Photographs: representative black and white photos. If the photos are taken as part of a survey for which the Society is to be curator of the negatives or color slides, a photo/catalog sheet needs to be included with the negatives/slides and the following needs to be provided below on this particular inventory site:         Roll/slide sheet #       Frame/slot #       Date Taken         See continuation sheet or attached photo & slide catalog sheet for list of photo roll or slide entries.       Shebotos/illustrations without negatives are also in this site inventory file.         FOR ALL PROPERTIES, INCLUDE THE FOLLOWING AS WELL       1.       Farmstead & District: (List of structures and buildings, known or estimated year built, and contributing or noncontributing status)         2. Barn:       A sketch f		
organization       Washington Historic Preservation Commission       date       4-9-2012         street & number       City Hall – 215 E. Washington St       telephone       319-653-6584         city or town       Washington       state       lowa       zip code       52353         ADDITIONAL DOCUMENTATION (submit the following items with the completed form)       FOR ALL PROPERTIES         1.       Map: showing the property's location in a town/city or township.       2.         2.       Site plan: showing the property's location in a town/city or township.       3.         3.       Photographs: representative black and white photos. If the photos are taken as part of a survey for which the Society is to be curator of the negatives or color slides, a photo/catalog sheet needs to be included with the negatives/slides and the following needs to be provided below on this particular inventory site:         Roll/slide sheet #       Frame/slot #       Date Taken         Bet continuation sheet or attached photo & slide catalog sheet for list of photo roll or slide entries.       Date Taken         Boll/slide sheet #       Frame/slot #       Da	11. Form Prepared By	
street & number City Hall – 215 E. Washington St telephone 319-653-6584		
city or town Washington	organization <u>Washington Historic Preservation Commission</u> da	ate <u>4-9-2012</u>
ADDITIONAL DOCUMENTATION (Submit the following items with the completed form)         FOR ALL PROPERTIES         1. Map: showing the property's location in a town/city or township.         2. Site plan: showing position of buildings and structures on the site in relation to public road(s).         3. Photographs: representative black and white photos. If the photos are taken as part of a survey for which the Society is to be curator of the negatives or color slides, a photo/catalog sheet needs to be included with the negatives/slides and the following needs to be provided below on this particular inventory site:         Roll/slide sheet #       Frame/slot #       Date Taken         Roll/slide sheet #       Frame/slot #       Date Taken         See continuation sheet or attached photo & slide catalog sheet for list of photo roll or slide entries.       Photos/illustrations without negatives are also in this site inventory file.         FOR CERTAIN KINDS OF PROPERTIES, INCLUDE THE FOLLOWING AS WELL       1. Farmstead & District: (List of structures and buildings, known or estimated year built, and contributing or noncontributing status)         2. Barn:       a. A sketch of the frame/truss configuration in the form of drawing a typical middle bent of the barn.         b. A photograph of the loft showing the frame configuration along one side.       C. A sketch floor plan of the interior space arrangements along with the barn's exterior dimensions in feet.         State Historic Preservation Offfice (SHPO) Use Only Below This Line       Concur with above survey opinion on National Register eligibility: Yes No <td< td=""><td>street &amp; number City Hall – 215 E. Washington St te</td><td>lephone <u>319-653-6584</u></td></td<>	street & number City Hall – 215 E. Washington St te	lephone <u>319-653-6584</u>
FOR ALL PROPERTIES           1. Map: showing the property's location in a town/city or township.           2. Site plan: showing position of buildings and structures on the site in relation to public road(s).           3. Photographs: representative black and white photos. If the photos are taken as part of a survey for which the Society is to be curator of the negatives or color slides, a photo/catalog sheet needs to be included with the negatives/slides and the following needs to be provided below on this particular inventory site:           Roll/slide sheet #	city or town Washington state low	wa zip code <u>52353</u>
	<ol> <li>Site plan: showing position of buildings and structures on the site in relation to public road.</li> <li>Photographs: representative black and white photos. If the photos are taken as part of a curator of the negatives or color slides, a photo/catalog sheet needs to be included with the needs to be provided below on this particular inventory site:</li></ol>	a survey for which the Society is to be ne negatives/slides and the following Taken Taken lide entries. buting or noncontributing status) of the barn.
Comments:	Comments:	

Evaluated by (name/title):

Page 1

### Iowa Site Inventory Form Continuation Sheet

Related District Number 92-00349

Commercial Building	Washington
Commercial Building Name of Property	<u>Washington</u> County
Name of Floperty	County
207-209 S. Marion Ave	Washington
Address	City

This form was prepared as part of a research/survey/nomination project in 2011-2012 funded by a HRDP grant from the State Historical Society of Iowa for the nomination of the Washington Downtown Historic District. The project was primarily structured to develop the nomination for the downtown, with additional research on each building documented on an Iowa Site Inventory form. This building was demolished during the course of the project.

#### 7. Narrative Description

The building was demolished in 2011 following a partial collapse during remodeling of the 207 half in 2008. It was a two story-brick building with two storefronts. The building exhibited features representing early 1850s-1860s construction in Washington, with pilasters at either end of the building and dividing the two halves. The 209 (south) half had a remodeled store front of faux brick and glass. The primary entry was on the right, but slightly recessed. The aluminum and glass two light display windows slanted back into the building slightly to permit a sloped concrete entry. The bulkhead below the display windows were covered in faux brick. The 207 (north) half had a remodeled store front of aluminum and glass. On the right side was an secondary entry to the second floor, and the primary entry door was next to it, but slightly recessed. The aluminum and glass two light display windows slanted back into the building slightly to permit a sloped concrete entry. Each half had three double-hung windows on the second story, with the segmental arches remaining intact on the 207 half. The 207 half also retained two-over-two-light double-hung wood windows. The brick patching on the 209 half shows alterations to the top of the windows and center opening from a entry to window. Brick corbel rows stepped out to the top of the building, and the center of the brick cornice line had a dogtooth pattern.

#### 8. Narrative Statement of Significance

Since the building has been demolished, it is not eligible for the NRHP.

The building appears on the 1869 Bird's Eye View drawing. Architectural features of the building suggest construction in the 1860s or late 1850s. The building may have originally been three storefronts wide, including 211 S. Marion, which was later remodeled separately (92-00570).

Sanborn maps and advertisements show the following uses in 207: in 1885, an ad in the Washington Press indicated The Fair Store owned by R.A. McCall at this location, selling dry goods and millinery per the 1885 Sanborn map. There is an opening to 205 to the north. On 1897 map, the space is vacant; in 1902 there is a jewelery store there; in 1909 it is the Star Movie Theater; by 1917 it is a meat market; ads indicate that Quality Feed & Seed Co. are located at this address in 1932, and Ramseyer's Hatchery in 1935. By 1941, The Gambles Hardware Store and Foster Radio Service share this address. In 1946, Earl May Seeds Store is the occupant. In the 1964 city directory, Payne's Radio-TV &

**Continuation Sheet** 

Page 2

Site Number <u>92-00568</u>

Related District Number 92-00349

Washington	
County	
Washington	
City	
	Washington

Appliance is there. At the time of the accidental collapse in 2008, the owner and occupant was Alfonso Ramundo, proprietor of La Tienda de la Cruz, a Mexican grocery.

Sanborn maps and advertisements show the following uses in 209: in 1885 the map lists a harness shop; in 1897, there is a cabinet shop there with offices on 2<sup>nd</sup>; in 1902 it is a grocery ware house, possibly for the grocery in 211 as a door has been added toward the rear which gives access to the next building. On the 1909 and 1917 maps, printing occurs in the building, and the city directory says the *Washington Democrat* newspaper is located there. The editor and publisher of the *Democrat* is Alex Miller, a unsuccessful candidate for governor of lowa in 1926, and the husband of Viola Babcock Miller, lowa's first female Secretary of State and founder of the lowa Highway Patrol. Printing is still located in this building on the 1931 Sanborn map. Ads from the *Washington Journal* in 1932 and 1934 show Burton's Inn, and then Burton's Cafe here, followed in the 1935 city directory by Chandler's Cafe. The 1941 city directory shows Pioneer Hybrid Corn at this location, and telephone directory listing in the yellow pages says that Earl May Seed Company is here in 1952 and 1956. In the 1964 city directory, the Washington City Extension Service is located in the building, where they remained until 2006.

#### 9. Major Bibliographical References

City/Telephone Directories, Washington. Various publishers, various dates. Available at the Washington Public Library.

Deed Records, Transfer Books, Auditor's Office, Washington County Courthouse, Washington, Iowa.

Newspaper advertisements, various years/dates, on microfilm at Washington Public Library: Washington Evening Journal Washington Gazette Washington Press

Patterson, Mary. Collection of historic images of Washington. Washington, IA.

Sanborn Map Company. "Washington, Iowa," Sanborn fire insurance maps. Pelham, NY: Sanborn Map Company, 1885, 1892, 1897, 1902, 1909, 1917, 1931, 1943.

Wagner, William (Des Moines architect). Photographs taken of downtown Washington in 1971. In collection of Washington Historical Society, Washington, Iowa.

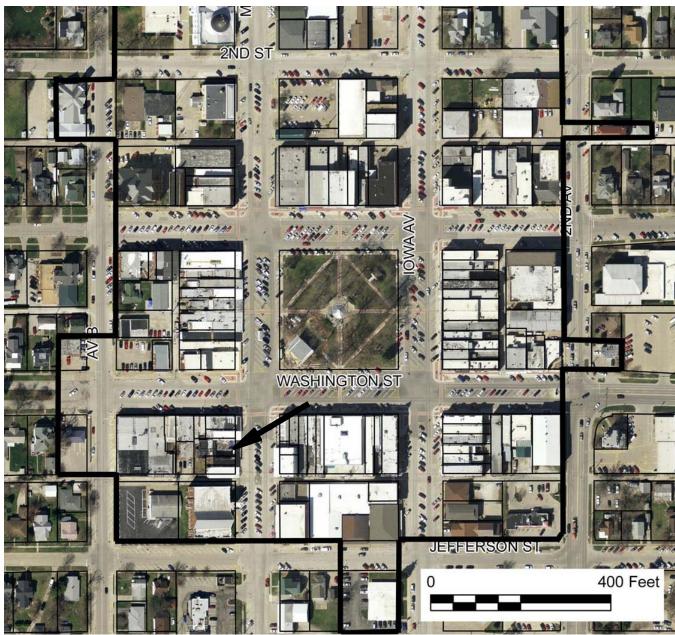
Page 3

Site Number 92-00568

Related District Number 92-00349

Commercial Building	Washington	
Name of Property	County	
207-209 S. Marion Ave	Washington	
Address	City	

#### Location map



2009 aerial photograph (Washington County) – line indicates survey/research area boundary

Site Number <u>92-00568</u>

Related District Number 92-00349

Page 4	
<u>Commercial Building</u>	Washington
Name of Property	County
207-209 S. Marion Ave	Washington
Address	City

#### Building plan (from assessor's website)

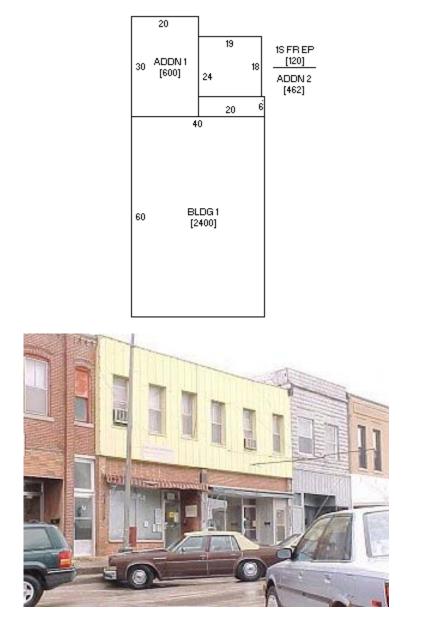


photo from assessor site (c.2008?)

## Continuation Sheet

Page 5

Site Number 92-00568

Related District Number 92-00349

Commercial Building	Washington	
Name of Property	County	
207-209 S. Marion Ave	Washington	
Address	City	

### **Historic images**



200 block of S. Marion around 1911 (Patterson collection)

Page 6

Commercial Building Name of Property

207-209 S. Marion Ave Address Site Number 92-00568

Related District Number 92-00349

Washington County

Washington


City



200 block of S. Marion in 1950s (Patterson collection)

Site Number 92-00568

Related District Number 92-00349



Building in 1971 (Wagner 1971)

Site Number <u>92-00568</u>

Related District Number 92-00349

Commercial Duilding	Mashington
Commercial Building	Washington
Name of Property	County
	·
207-209 S. Marion Ave	Washington
Address	City
	- 2

### **Digital photographs**

Page 8



Photograph 92-00568-001 - East elevation, looking west (McCarley, September 20, 2011)