Site Inventory Form ⊠ New □ Supplemental State Inventory No. 92-00602 Part of a district with known boundaries (enter inventory no.) 92-00349 State Historical Society of Iowa Relationship: 🛛 Contributing 🗆 Noncontributing (November 2005) Contributes to a potential district with yet unknown boundaries National Register Status: (any that apply)  $\Box$  Listed  $\Box$  De-listed  $\Box$  NHL  $\Box$  DOE 9-Digit SHPO Review & Compliance (R&C) Number \_\_\_\_\_ Non-Extant (enter year) 1. Name of Property historic name Commercial Building other names/site number <u>Downtown Survey Map # DT- 155</u> 2. Location street & number 105 W. Washington Street vicinity, county <u>Washington</u> city or town Washington Legal Description: (If Rural) Township Name Township No. Range No. Section Quarter of Quarter (If Urban) Subdivision Original Plat Block(s) 18 Lot(s) Lot 1 – W 16' 8" of E 53.5' 3. State/Federal Agency Certification [Skip this Section] 4. National Park Service Certification [Skip this Section] 5. Classification Category of Property (Check only one box) Number of Resources within Property  $\boxtimes$  building(s) If Non-Eligible Property If Eligible Property. enter number of: district Enter number of: Contributing Noncontributing site buildings 1 buildings □ structure sites sites object structures structures objects objects Total Total Name of related project report or multiple property study (Enter "N/A" if the property is not part of a multiple property examination). Historical Architectural Data Base Number Title 6. Function or Use Current Functions (Enter categories from instructions) Historic Functions (Enter categories from instructions) 02E05 hardware store 02E12 butcher 02E / 09G Horticulture - floral shop 09A eggs 11D03 dentist 09G Horticulture - floral shop 7. Description Architectural Classification (Enter categories from instructions) **Materials** (Enter categories from instructions) 09F05 Commercial: Brick Front foundation 04C Limestone 05B Italianate walls (visible material) 03 Brick roof other **Narrative Description** (SEE CONTINUATION SHEETS, WHICH MUST BE COMPLETED) 8. Statement of Significance Applicable National Register Criteria (Mark "x" representing your opinion of eligibility after applying relevant National Register criteria) Yes No More Research Recommended Property is associated with significant events. А Yes No More Research Recommended

Property yields significant information in archeology or history.

D

Yes No More Research Recommended

В Property is associated with the lives of significant persons. X Yes No More Research Recommended С Property has distinctive architectural characteristics.

County <u>Washington</u> Address <u>105 W. Washington Street</u>	Site Number <u>92-00602</u> District Number 92-00349
City <u>Washington</u>	
Criteria Considerations         □ A Owned by a religious institution or used for religious purposes.         □ B Removed from its original location.         □ C A birthplace or grave.         □ D A cemetery	
Areas of Significance (Enter categories from instructions) Significant Dates Construction date	
	k if circa or estimated date
02: Architecture	
Significant Person       Architect/Builder         (Complete if National Register Criterion B is marked above)       Architect	
Builder	
Narrative Statement of Significance (X SEE CONTINUATION SHEETS, WHIC	CH MUST BE COMPLETED)
9. Major Bibliographical References	
Bibliography See continuation sheet for citations of the books, articles, and other sources used in p	preparing this form
10. Geographic Data UTM References (OPTIONAL)	
Zone Easting Northing Zone Easting	Northing
$\begin{array}{cccccccccccccccccccccccccccccccccccc$	
See continuation sheet for additional UTM references or comments	
11. Form Prepared By	
	. McCarley, consultant, Davenport
organization <u>Washington Historic Preservation Commission</u> da	ate <u>April 3, 2012</u>
street & number <u>City Hall – 215 E. Washington St</u> te	elephone <u>319-653-6584</u>
city or town <u>Washington</u> state <u>lo</u>	wa zip code <u>52353</u>
Roll/slide sheet #       Frame/slot #       Date         Roll/slide sheet #       Frame/slot #       Date         See continuation sheet or attached photo & slide catalog sheet for list of photo roll or sl       Photos/illustrations without negatives are also in this site inventory file.         FOR CERTAIN KINDS OF PROPERTIES, INCLUDE THE FOLLOWING AS WELL         1. Farmstead & District: (List of structures and buildings, known or estimated year built, and contrit         2. Barn:         a. A sketch of the frame/truss configuration in the form of drawing a typical middle bent         b. A photograph of the loft showing the frame configuration along one side.         c. A sketch floor plan of the interior space arrangements along with the barn's exterior of         State Historic Preservation Office (SHPO) Use Only Below This Line	a survey for which the Society is to be ne negatives/slides and the following Taken Taken lide entries. puting or noncontributing status) of the barn.
Comments:	

Evaluated by (name/title):

Date: \_\_\_\_\_

Related District Number 92-00349

Commercial Building	Washington	
Name of Property	County	
105 W. Washington Street	Washington	
Address	City	

This form was prepared as part of a research/survey/nomination project in 2011-2012 funded by a HRDP grant from the State Historical Society of Iowa for the nomination of the Washington Downtown Historic District. The project was primarily structured to develop the nomination for the downtown, with additional research on each building documented on an Iowa Site Inventory form. The information below is taken from the table in the August 2012 draft of the nomination, with additional information documented on the property and photographs in the following sections.

Commercial building - 105 W. Washington - State #92-00602 - Map #102 ~ 1 contributing building (A and C) - c.1860s - Italianate

Historic information:

Page 1

1856 - D.H./A. Hott opened "Hott Stoves" on south side - A. Hott moved stove/tinware business in 10-1872 to north side

10-1872 - Perry & Hise opened egg business in old room of Hott - bought bldg in 12-1872; "eggs" here in 1885 - various names (Hise & Reister, Hise & Chilcote) - 1890 - Hise & Co moved egg/poultry business to near railroad and Hise sold this bldg

- 1890s-c.1937 meat market here Bush (1890s?), Crone & Oriez (1910), Oriez & Speer (1920s-1935); 2nd story Dr. W.B. Crooks, dentist
- 4-1-1938 Wolf Flower Shop opened here Frank and son Preston continued by Preston and son Harold Wolf

1938-1960s - Wolf Flower Shop 1960s-2000s - Wolf Floral Company 2012 - Wolf Floral Company

Architectural information: Height: 2 story

Walls: brick

Storefront: 1990s remodel

Windows: 4/4 wood and others

Architectural details: arch 3rd story windows, quoins, square 2nd story bay window

Architect/Builder: -

Modifications: Historic: -; Non-historic: storefront remodel

### 7. Narrative Description

This is a three story brick commercial building. The early construction by the 1860s resulted in a three story height nearly comparable to the taller two story buildings built later on either side. The facade faces north, and the first story has been remodeled. There is a small narrow entry to the second and third stories at the left side, with a single small concrete step in front of it. The entry has a multi-light wood door. The storefront window is glass and set at an slight angle from the sidewalk back to a recessed entry door. There is new board and batten siding on the bulkhead, above the window and door, and on the right hand wall from the facade to the doorway. Across the width of the facade between the first and second stories is a thick beam with decorative ends which has Wolf Florist painted in script. This beam was uncovered during repair and remodeling work during the fall of 2011.

Page 2

### Iowa Site Inventory Form Continuation Sheet

Site Number <u>92-00602</u>

Related District Number 92-00349

Washington	
County	
Washington	
City	
	County Washington

There are brick quions on each corner of the building. On the right side, the quoin pattern ends about eight feet above the sidewalk, where it becomes plain bond.

The second story has a large oriel window with three double-hung windows across the facade and one double-hung window on each side as it projects from the facade. The oriel window bulkhead area has a wavy wooden insert which appears to be original to the window. There are wood brackets at the top of the oriel window. The double-hung windows and brackets are new replacements which were part of the 2011 project.

The third story has three arch windows, with the center four-over-four-light double-hung window taller than the side two-over-four-light window. Above the third floor windows the bricks extend forward from the main facade, making a cornice that is even with the top of the quoins. Recent repair work changed this detail from a single step projection to a two step projection. There is no other decoration on the cornice, and historic photographs do not show any decorative detail either.

#### 8. Narrative Statement of Significance

This building appears to contribute historically and architecturally to the Washington Downtown Historic District.

The building with its distinctive third story windows appears on the 1869 Bird's Eye View Drawing of Washington. Its construction date prior to this point has not been determined through the research for this project. The earliest transfer located was from A.W. and Wm. E. Chilcote to J.G. Hise and H.B. Perry on December 7, 1872. A.W. Chilcote was a prominent businessman and involved in other real estate as well. The Washington Press noted on October 2 that A. Hott was moving to Richards building on north side, and on October 16 that Aaron Hott was in Richard Bros' fine new block on the north side. Mr. Perry, an egg dealer, moved into Hott's old room. Per an 1871 article, A. Hott, dealer in stoves and house furnishings, had been in Washington for 15 years. He carried a variety of stoves, as well as operating a first class tin shop, working with tin, sheet iron, copper ware, guttering, and roofing ("Washington," Washington Press, September 27, 1871). The 1880 biographies in the county history note that A. Hott & Son were dealers in stoves, tinware, and house furnishings. Aaron Hott settled here in 1856 and started his present business. J.H. Chilcote moved here in 1863, and he was a partner of A. Hott for several years. An advertisement on May 7, 1856 notes that "Hott Stoves" (D.H. Hott) was in business on the south side of the square, selling stoves and tinware. On May 3, 1865, Wilson & Hott advertised stoves, tinware, and furniture for sale, located on southeast corner one door east (or south?) of Malin's store. The building at 205 S. Marion was purchased in March 1868 by S.C. Corbin and A. Hott from O.G. Russell. An ad in the Washington Press in May 1868 says Corbin & Hott Stoves - two doors north of Post Office. They sold that building to Wm. Hollingsworth in July 1875. It was unknown if Hott may have been located here as early as 1856, or the length of time he may have operated here.

Page 3

### Iowa Site Inventory Form Continuation Sheet

Site Number <u>92-00602</u>

Related District Number 92-00349

Commercial Building	Washington	
Name of Property	County	
105 W. Washington Street	Washington	
Address	City	

The oldest Sanborn map, from 1885, shows the building used for Eggs, and an ad in the Washington Democrat from April 17, 1889 mentions Hise Egg House on the south side of the square. As noted above, the *Washington Press* noted on October 16 that Mr. Perry, an egg dealer, moved into Hott's old room, and J.G. Hise and H.B. Perry bought this building on December 7, 1872. A later biography of Winfield Scott Reister notes that he went into poultry business and butter and egg business with brother-in-law Gola Hise in 1878, working together for a few years before dissolving the partnership (*Evening Journal,* April 3, 1926 – 25<sup>th</sup> anniversary edition, page 13). In1890, Hise & Co bought the old United Brethren church and moved it to a property near the railroad tracks with the old Congregational and old Second United Presbyterian buildings. They used them for their egg, butter, and poultry business (Fisher 1978: 173).

Transfer records show that J.G. Hise sold the property to D. E. Bush in September of 1890. Bush and Van Nostrand's meat market was reportedly to move to Wagner's new building (208 S. Iowa?) in May 1889 (*Gazette,* May 8, 1889), but perhaps they relocated here, assuming the same people involved. The 1897 and 1902 Sanborn maps show "meat" as the use here.

The 1910 City Directory lists Crone & Oriez Meat Market at that location (then 103, renumbered to 105 in the 1920s). Dr. W.B. Crooks, dentist, is also listed with an office on the second story. By 1926, a telephone book listing has Oriez & Speer Meat Market here. The last listing for Oriez & Speer is in 1935.

On April 1, 1938, the Wolf Floral Company opened a flower store on the south side of the square in this building. They were established in 1913, operating from their greenhouses only prior to this date. The company was founded by Frank Wolf and Elmer Keck in 1913. Keck left in 1914, and Preston Wolf joined instead. In 1939, Frank continued to operate the greenhouses south of the county hospital, while Preston was in the store. Preston continued the business after his father's death, and his son Harold joined Wolf's Flower Shop by 1953. The name evolved to Wolf Floral Company by the 1970s, and they continue to operate in this building.

*Evening Journal,* April 3, 1926 – 25<sup>th</sup> anniversary edition page 25 – Wolf Floral Company – established in 1913 – 15,000 square feet of greenhouses – roses, carnations, etc. – recently bought nursery stock of Rev. W.R. Stryker – take over business – operate from greenhouses – father and son – H. Preston Wolf and Frank T. Wolf

*Evening Journal* – Centennial Celebration – August 1939 page 13 – Wolf Floral Company – opened flower store on April 1, 1938 – beautiful Colonial style flower shop on south side of square – only store of kind in Iowa in town size of Washington – fresh cuttings from flowers in greenhouses arrive multiple times per day – refrigerator compartments to keep fresh – bulb rooms in basement – fresh cut flowers, potted plants, funeral pieces, vases, pottery, candles, cactus, novelty plants – Wolf greenhouses established in 1913 – 5,000 square feet of glass – grown to 30,000 square feet now – thoroughly modern – dealers for Vaughn's seeds – founded by Frank Wolf and Elmer Keck in 1913 – Keck left in 1914 and Preston Wolf joined instead – both continue – Frank at greenhouses and Preston in store – nursery is five acres south of county hospital – fruit and shade trees, shrubs,

Page 4

## Iowa Site Inventory Form Continuation Sheet

Site Number <u>92-00602</u>

Related District Number 92-00349

Commercial Building	Washington	
Name of Property	County	
105 W. Washington Street	Washington	
Address	City	

evergreens, hardy vines, rose bushes, small fruit plants, and hardy perennials – landscaping services offered - list of agents in Keota, Wellman, Richland, Brighton, Wayland, Columbus Junction, and Sigourney

*Washington Evening Journal,* 60<sup>th</sup> Anniversary Edition, February 27, 1953, page 85 – Wolf's Flower Shop – Mr. and Mrs. Preston Wolf – started in business with father in 1914 – took over after death as sole owner – son Harold now also in business – sales rooms on south side of square – greenhouses on south edge of town near hospital

Bicentennial Edition, *Evening Journal*, July 1, 1976, 25 – Wolf Floral Company – since 1913 – fresh flower arrangements for weddings, funerals, hospitals, and homes – also artificial and dried arrangements

*Souvenir History of Washington, Iowa* 1989: 3 - Wolf Floral - one of 14 business still on square in 1989 in same location as 1964 - under new management since then

#### 9. Major Bibliographical References

City/Telephone Directories, Washington. Various publishers, various dates. Available at the Washington Public Library.

Deed Records, Transfer Books, Auditor's Office, Washington County Courthouse, Washington, Iowa.

Newspaper advertisements, various years/dates, on microfilm at Washington Public Library: Washington Evening Journal Washington Gazette Washington Press

Patterson, Mary. Collection of historic images of Washington. Washington, IA.

Sanborn Map Company. "Washington, Iowa," Sanborn fire insurance maps. Pelham, NY: Sanborn Map Company, 1885, 1892, 1897, 1902, 1909, 1917, 1931, 1943.

Wagner, William (Des Moines architect). Photographs taken of downtown Washington in 1971. In collection of Washington Historical Society, Washington, Iowa.

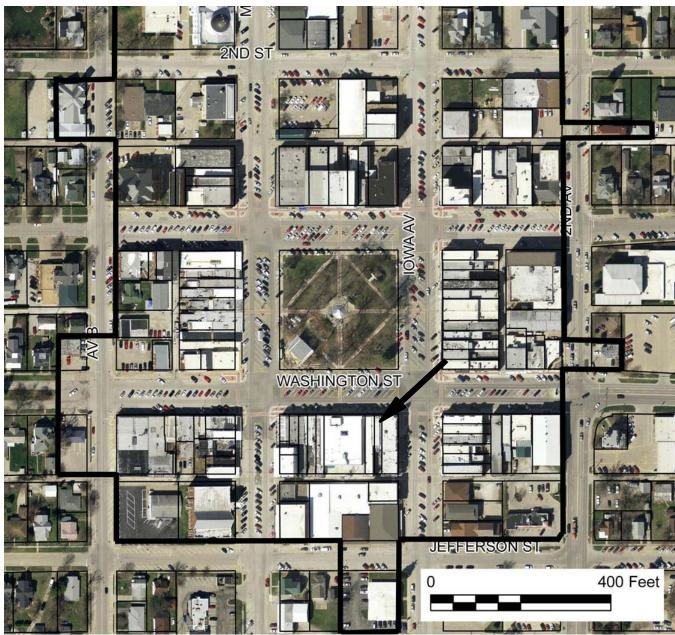
Page 5

Site Number <u>92-00602</u>

Related District Number 92-00349

Commercial Building	Washington
Name of Property	County
105 W. Washington Street	Washington
Address	City

#### Location map



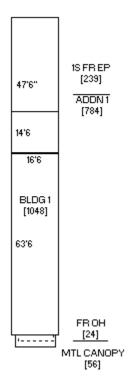
2009 aerial photograph (Washington County) – line indicates survey/research area boundary

Site Number <u>92-00602</u>

Related District Number 92-00349

Page 6	
Commercial Building Name of Property	Washington County
<u>105 W. Washington Street</u> Address	Washington City

#### Building plan (from assessor's website)

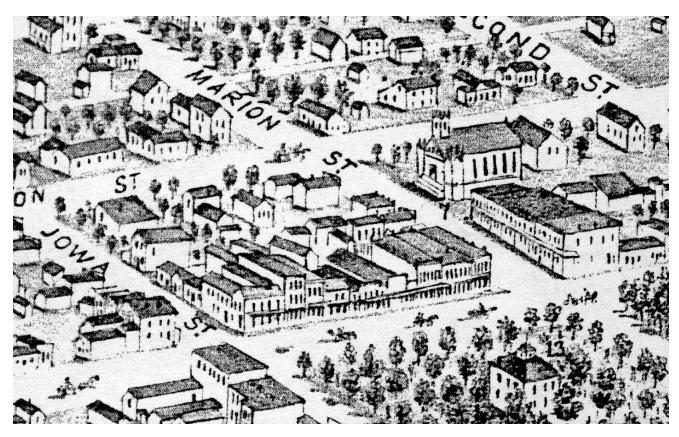


Site Number 92-00602

Related District Number 92-00349

Washington	
County	
Washington	
City	
	Washington

### Historic images



1869 Birds-eye perspective of Washington, looking south

Iowa Department of Cultural Affairs State Historical Society of Iowa

### Iowa Site Inventory Form Continuation Sheet

Site Number <u>92-00602</u>

Related District Number 92-00349

Page 8		
Commercial Building	Washington	
Name of Property	County	
105 W. Washington Street	Washington	
Address	City	



153 S. side of Square, Washington, Ia. International Stereograph Co., Decatur, III.

South side of the square in the 1910s (Patterson collection - Ray)

Iowa Department of Cultural Affairs State Historical Society of Iowa

### Iowa Site Inventory Form Continuation Sheet

Page 9

Site Number <u>92-00602</u>

Related District Number 92-00349

Commercial Building	Washington	
Name of Property	County	
105 W. Washington Street	Washington	
Address	City	



South side of the square in the 1910s (Patterson collection)

Page 10

Site Number 92-00602

Related District Number 92-00349

Commercial Building	Washington	
Name of Property	County	
105 W. Washington Street	Washington	
Address	City	



South side of the square in the late 1930s (Patterson collection)

Page 11

Site Number <u>92-00602</u>

Related District Number 92-00349

Commercial Building	Washington
Name of Property	County
<u>105 W. Washington Street</u> Address	<u>Washington</u> City
IS. INC.	<text></text>

Building in 1971 (Wagner 1971)

Site Number 92-00602

Related District Number 92-00349

Commercial Building	Washington	
Name of Property	County	
105 W. Washington Street	Washington	
Address	City	

### **Digital photographs**

Page 12



Photograph 92-00602-001 - North elevation, looking south (McCarley, September 20, 2011)

Page 13

Site Number <u>92-00602</u>

Related District Number 92-00349

Washington	
County	
Washington	
City	
	County Washington



Photograph 92-00602-002 - North elevation, looking south (Patterson, August 5, 2012)