Site Inventory Form State Historical Society of Iowa (November 2005)	State Inventory N Part of a districtor Relationship Contributes to a National Register 9-Digit SHPO Rev Non-Extant (er	t with kn o: ⊠ Co a potenti Status:(a view & C	own bounda intributing [ial district wit any that app compliance (F	ries (enter i ☐ Noncontri h yet unkno ly) ☐ Listed	buting wn bounda □ De-liste	o.) <u>92-0034</u> iries	
1. Name of Property							
historic name <u>lowa Gas & Electri</u>	c Company						
other names/site number	own Survey Map #	DT-158					
2. Location							
street & number 111 East Wash	ington Street						
city or town <u>Washington</u>				vicinity, c	ounty <u>V</u>	<u>Vashington</u>	
Legal Description: (If Rural) Townsl	nip Name	Towi	nship No.	Range No	. Section	Quarter of	Quarter
(If Urban) Subdivision Origin	` '		Lot(s) H				
3. State/Federal Agency Certific							
4. National Park Service Certific5. Classification	ation [Skip this Se	ection]					
☐ district ☐ site ☐ structure ☐ object Name of related project report or mutitle	si st ol _ To	uildings tes ructures bjects otal	3		— — — — of a multiple p	ntributing buildings sites structures objects Total property examinural Data Base	nation).
6. Function or Use	form in the standard of		Current Eu	notions (Fal			>
Historic Functions (Enter categories			Current Fu	·		from instruction	is)
02G01: cafe, 02B Professional –	tax preparation		02E: specia	alty store -el	ectronics		
02E08: beauty salon		_					
7. Description Architectural Classification (Enter	to see to the top to the top	£:>	Matariala (5			::>	
,	categories from instruc	,	Materials (E	inter categorie		ŕ	
09F05: Commercial / brick front		<u>—</u>	foundation		04: stone	– 8" limstor	<u>ie & brick</u>
		<u> </u>	walls (visible	e material)	03: brick	– 8" thick	
		_	roof		02: 3-ply	compo/woo	d deck
Narrative Description (SEE CONTINUA	ATION SHEETS, WHIC		other BE COMPLETED	D)			
8. Statement of Significance	and "sa" no page a safeta a co	onlals:	f aliaibility -ft	annlying	ont Niction - I D	opiotes estent \	
Applicable National Register Criteria (Ma ☐ Yes ☐ No ☐ More Research Recomme	nded nded nded	A Pro B Pro C Pro	of eligibility after operty is associal operty is associal operty has distin operty yields sig	ated with signifi ated with the livinctive architectu	cant events. es of significa ıral characteri	int persons. stics.	

County Washington Address 111 East Washington Str	
City <u>Washington</u>	District Number <u>92-00349</u>
for religious purposes.	econstructed building, object, or structure. commemorative property. s than 50 years of age or achieved significance within the past years.
Areas of Significance (Enter categories from instructions)	Significant Dates
OF: Commons	Construction date 1902 ⊠ check if circa or estimated date
05: Commerce	
Significant Person (Complete if National Register Criterion B is marked above)	Architect/Builder Architect unknown Builder
Narrative Statement of Significance (SEE CONTIN	UATION SHEETS, WHICH MUST BE COMPLETED)
9. Major Bibliographical References	
Bibliography See continuation sheet for citations of the books, artic	es, and other sources used in preparing this form
10. Geographic Data UTM References (OPTIONAL)	
Zone Easting Northing	Zone Easting Northing
1	2
	· -
See continuation sheet for additional UTM references or con 11. Form Prepared By	ments
name/title Stacy A. Nielsen, volunteer	Rebecca L. McCarley, consultant, Davenport
organization Washington Historic Preservation Commissi	on dateJuly 19, 2012
street & number City Hall – 215 E. Washington St	telephone <u>319-653-6584</u>
city or town Washington	state <u>lowa</u> zip code <u>52353</u>
ADDITIONAL DOCUMENTATION (Submit the following items	with the completed form)
	site in relation to public road(s). photos are taken as part of a survey for which the Society is to be needs to be included with the negatives/slides and the following lot # Date Taken lot # Date Taken lot # Date Taken heet for list of photo roll or slide entries. ventory file. FOLLOWING AS WELL estimated year built, and contributing or noncontributing status) rawing a typical middle bent of the barn. along one side. ong with the barn's exterior dimensions in feet.
Concur with above survey opinion on National Register elig	
☐ This is a locally designated property or part of a locally	
Comments:	
Evaluated by (name/title):	Date:

Iowa Department of Cultural Affairs State Historical Society of Iowa

Iowa Site Inventory Form Continuation Sheet

Site Number _	92-00594
Related District Number	92-00349

Washington	
County	
Washington	
City	
	County Washington

This form was prepared as part of a research/survey/nomination project in 2011-2012 funded by a HRDP grant from the State Historical Society of Iowa for the nomination of the Washington Downtown Historic District. The project was primarily structured to develop the nomination for the downtown, with additional research on each building documented on an Iowa Site Inventory form. The information below is taken from the table in the August 2012 draft of the nomination, with additional information documented on the property and photographs in the following sections.

lowa Gas and Electric Company - **111 E. Washington -** State #92-00594 - Map #88 ~ 1 contributing building (A) - c.1902 - Queen Anne (modified)

Historic information:

c.1902 - built for Winfield Smouse - owned until 1920; 1906-1924 - Iowa Gas and Electric Company

1925-c.1926 - Iowa Southern Utitilies office 1937 - Morgan's Café; 1940 - Gidley Café

c.1942-c.1973 - State Café (opered by Max & Twila Owens in 1950s)

1975 - H&R Block

2012 - Computer Xstream

Architectural information:

Height: 2 story Walls: brick

Storefront: c.1950s - permastone Windows: oriel window replaced

Architectural details: metal cornice with brackets, arch center, and rosettes

Architect/Builder: -

Modifications: Historic: c.1950s - permastone on storefront (before 1971); Non-historic: 1975 - oriel window removed and replaced with permastone

7. Narrative Description

This is a two-story brick building built around 1902. The storefront appears remodeled in the 1950s or 1960s with permastone applied. Likewise, the oriel window on the second story was removed and replaced with a perastone section with a picture window and flanking double-hung windows, though this was completed after the 1971 photograph. The original decorative cornice remains. The cornice has larger brackets at the ends, and paired ones that separate the cornice into three sections. A row of circles are at the bottom of the cornice. The center section has a large semi-circle arch pediment.

8. Narrative Statement of Significance

The Iowa Gas & Electric Company building appears to contribute historically to the Washington Downtown Historic District.

Iowa Department of Cultural Affairs State Historical Society of Iowa

Iowa Site Inventory Form Continuation Sheet

Site Number _	92-00594
Related District Number	92-00349

Washington	
County	
Washington	
City	
	County Washington

CH Wilson & wife and FE Lamphere & wife sold this property to a TT Keeley on February 5, 1890. TT. Keeley & wife sold property to a Rachael A. Riley on April 7, 1891. The 1892 Sanborn map lists the property as a single family dwelling. Directory for 1894 has no listing for this site. Racahael A. Riley sells to JH Young on April 24, 1894. JH Young sells to Winfield Smouse on January 9, 1895. A small one-story repair shop is shown on the 1897 Sanborn map.

Winfield Smouse built this two-story building sometime between the 1897 and 1902 Sanborn maps. The 1902 Sanborn map listed the property as vacant, so it was perhaps recently completed at this time. Thus, 1902 is used as the construction date. In 1906, the Washington Illuminating Company (owned by Smouse) was sold to The Iowa Gas and Electric Illuminating Company (owned by the Carson brothers) for \$36,500. The new company replaced lines and upgraded services (Burrell 1909, Vol. 1: 417). An ad in the *Evening Journal* on May 1, 1906 notes that the Iowa Gas & Electric was located at 111 E. Washington. It is possible that Smouse's company was previously located here as well. The 1909 Sanborn map shows Iowa Gas and Electric Company here. They continue to be listed here in advertisements through 1918. The 1917 Sanborn map shows electrical supplies here. The 1910 directory lists Dr. Ida Bailey "specializing in diseases of women and children" at 111 1/2 E. Washington.

Winfield Smouse & wife sold the building to Mary V. Anderson on October 30, 1920. Iowa Gas and Electric Company was bought by Iowa Southern Utilities Company in 1924. They bought the adjacent building at 109 E. Washington in 1925, apparently using both storefronts. Iowa Gas & Electric Company had expanded through the early 20th century, with other towns added in 1916 and 1917 to their operations. Over 500 farm customers were added from 1918 to 1921. All their equipment and plants were sold in 1924 to Iowa Southern Utilities Company, headquartered in Centerville. By 1926, it was one of the largest utility companies in Iowa, serving 144 communities in 25 counties in southeast Iowa ("The 'Evolution' of Gas and Electricity in Washington," *Evening Journal*, April 3, 1926, 37 (E)). The 1931 Sanborn map shows a store at 109 and office at 111 E. Washington with a opening between the spaces. An electrical shop and supply store is in the rear section of 109.

Evening Journal – Washington County Centennial Celebration – July 1936, page 79 – Iowa Southern Utilities Co – cost of electric service lowered by 50% in county since 1925 – serving community for last 11 years – marked growth in use of service – 65 people in offices, repair shop, merchandise department, plans, and line construction crews in Washington County – about 200 miles of transmission lines in county – about 17 miles of gas mains in Washington – also serving rural farmers – interior photo of display room

The 1935 telephone directories list Iowa Southern Utilities at 109 E. Washington, with no listing for 111 specifically. The 1935 directory lists HM Ward at 111 ½ E. Washington.

On May 10, 1937, the *Washington Evening Journal* ran an ad for Morgan's Cafe "west of State Theater" – Mother's Day special chicken dinner. This appears to be this building. Howard L. Anderson & wife sell property to a Edna May Alcorn on June 16, 1939. By 1940, Gidley Cafe opened in 111 E. Washington, with Iowa Southern Utilities at 109 E. Washington only. The 1941 city directory lists Washington Cafe at 111 and Ronald E. Jenning, Jas. R. Jenning and WE Morgan at 111 ½ E.

Iowa Department of Cultural Affairs State Historical Society of Iowa

Iowa Site Inventory Form Continuation Sheet

Site Number _	92-00594
Related District Number	92-00349

Washington	
County	
Washington	
City	
	County Washington

Washington. A 1943 photograph shows the original facade of the building with a cafe opened here. The 1943 Sanborn map shows a restaurant here.

A "Mother's Day Special" advertisement ran in the Washington Evening Journal for the State Cafe -3 doors west of the State Theater - on May 7, 1943 on page 8. State. The 1950's research lists State Cafe at 111 E. Washington and 111 ½ for a Mrs. WL Alcorn. In 1953, the State Café was operated by Max and Twila Owens. The 1964 directory continues to list the State Cafe at 111 E. Washington.

On April 8, 1967 Helen Alcorn Cressey & husband (formerly Helen G. Alcorn) sold the property to Max W. and Twila Owens. The 1971 photograph shows the State Cafe here, with air conditioning and fountain service. The permastone storefront is in place by this date. The oriel window remains on the second story, replaced at a later date.

9. Major Bibliographical References

City/Telephone Directories, Washington. Various publishers, various dates. Available at the Washington Public Library.

Deed Records, Transfer Books, Auditor's Office, Washington County Courthouse, Washington, Iowa.

Newspaper advertisements, various years/dates, on microfilm at Washington Public Library:

Washington Evening Journal Washington Gazette Washington Press

Patterson, Mary. Collection of historic images of Washington. Washington, IA.

Sanborn Map Company. "Washington, Iowa," Sanborn fire insurance maps. Pelham, NY: Sanborn Map Company, 1885, 1892, 1897, 1902, 1909, 1917, 1931, 1943.

Wagner, William (Des Moines architect). Photographs taken of downtown Washington in 1971. In collection of Washington Historical Society, Washington, Iowa.

Site Number 92-00594

Related District Number 92-00349

Page 4

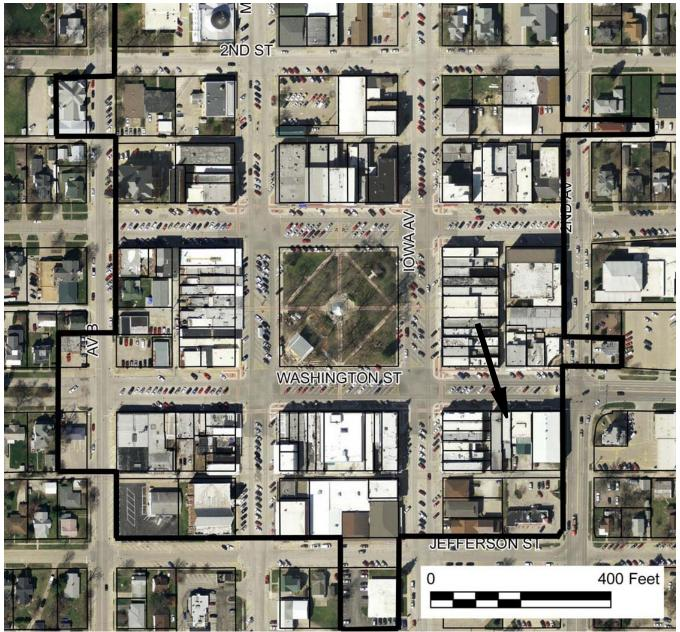
Iowa Gas & Electric Company Washington

Name of Property County

111 East Washington Street Washington

Address City

Location map



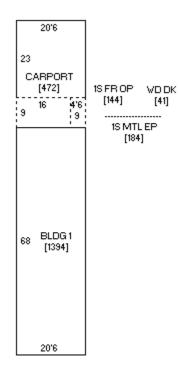
2009 aerial photograph (Washington County) – line indicates survey/research area boundary

Site Number 92-00594

Related District Number 92-00349

Washington	
County	_
Washington	
City	
	County Washington


Building plan (from assessor's website)



Site Number <u>92-00594</u> Related District Number 92-00349

Page 6		
_lowa Gas & Electric Company	Washington	
Name of Property	County	
111 East Washington Street	Washington	
Address	City	

Historic images



gathered on Washington Street near the State Theater with items for sale such as

Site Number 92-00594

Related District Number 92-00349

Page 7

lowa Gas & Electric Company Name of Property	Washington County	
111 East Washington Street	Washington	
Address	City	



Building in 1971 (Wagner 1971)

Site Number 92-00594

Related District Number 92-00349

Page 8		
_lowa Gas & Electric Company	Washington	
Name of Property	County	
_111 East Washington Street	Washington	
Address	City	

Digital photographs



Photograph 92-00594-001 - North elevation, looking south (McCarley, September 20, 2011)