Site Inventory Form ⊠ New □ Supplemental State Inventory No. <u>92-00600</u> Part of a district with known boundaries (enter inventory no.) 92-00349 State Historical Society of Iowa Relationship: ⊠ Contributing □ Noncontributing □ Contributes to a potential district with yet unknown boundaries (November 2005) National Register Status: (any that apply) \Box Listed \Box De-listed \Box NHL \Box DOE 9-Digit SHPO Review & Compliance (R&C) Number _____ Non-Extant (enter year) 1. Name of Property historic name Brindley's Standard Oil Station other names/site number <u>Downtown Survey Map # DT- 145</u> 2. Location street & number 202 E. Washington Street vicinity, county <u>Washington</u> city or town Washington Legal Description: (If Rural) Township Name Township No. Range No. Section Quarter of Quarter (If Urban) Subdivision Original Plat Block(s) 11 Lot(s) Lot 5 S 57.75' 3. State/Federal Agency Certification [Skip this Section] 4. National Park Service Certification [Skip this Section] 5. Classification Category of Property (Check only one box) Number of Resources within Property \boxtimes building(s) If Non-Eligible Property If Eligible Property. enter number of: district Enter number of: Contributing Noncontributing site buildings 1 buildings structure sites sites object structures structures objects objects Total Total Name of related project report or multiple property study (Enter "N/A" if the property is not part of a multiple property examination). Historical Architectural Data Base Number Title 6. Function or Use **Historic Functions** (Enter categories from instructions) **Current Functions** (Enter categories from instructions) 14D07 Transportation / road-related / gas station 02G Commerce / restaurant / ice cream shop 7. Description Architectural Classification (Enter categories from instructions) **Materials** (Enter categories from instructions) 09F08 Commerce: Roadside Commercial 10B Concrete / poured foundation walls (visible material) 05 Metal roof other **Narrative Description** (SEE CONTINUATION SHEETS, WHICH MUST BE COMPLETED) 8. Statement of Significance Applicable National Register Criteria (Mark "x" representing your opinion of eligibility after applying relevant National Register criteria) Yes No More Research Recommended Property is associated with significant events. А Yes No More Research Recommended В Property is associated with the lives of significant persons. Yes No More Research Recommended С Property has distinctive architectural characteristics. ☐ Yes ☐ No ☐ More Research Recommended D Property yields significant information in archeology or history.

County <u>Washington</u> Address <u>202 E. Washington Street</u>	Site Number <u>92-00600</u> District Number <u>92-00349</u>
Criteria Considerations A Owned by a religious institution or used for religious purposes. B Removed from its original location. C A birthplace or grave. D A cemetery	ect, or structure.
Areas of Significance (Enter categories from instructions) Significant Dates Construction date	
_	neck if circa or estimated date vation
02: Architecture	
Significant Person (Complete if National Register Criterion B is marked above)Architect/Builder Architect	
Builder	
Narrative Statement of Significance (X SEE CONTINUATION SHEETS, W	HICH MUST BE COMPLETED)
9. Major Bibliographical References	
Bibliography See continuation sheet for citations of the books, articles, and other sources used	in preparing this form
10. Geographic Data UTM References (OPTIONAL)	
Zone Easting Northing Zone Easting	Northing
$\begin{array}{cccccccccccccccccccccccccccccccccccc$	
See continuation sheet for additional UTM references or comments	
11. Form Prepared By	
name/title Mary Patterson, Chair Rebecca	a L. McCarley, consultant, Davenport
organization <u>Washington Historic Preservation Commission</u>	date <u>April 28, 2012</u>
street & number City Hall – 215 E. Washington St	telephone <u>319-653-6584</u>
city or town Washington state	lowa zip code <u>52353</u>
ADDITIONAL DOCUMENTATION (Submit the following items with the completed form)	
Roll/slide sheet # Frame/slot # Da	of a survey for which the Society is to be h the negatives/slides and the following ate Taken ate Taken or slide entries. LL ntributing or noncontributing status) ent of the barn.
Concur with above survey opinion on National Register eligibility: Ves No	More Research Recommended
Concur with above survey opinion on National Register eligibility: \Box Yes \Box No \Box This is a locally designated property or part of a locally designated district.	INDIE RESEARCH RECOMMENDED
Comments:	

Evaluated by (name/title):

Date: _____

Related District Number 92-00349

Brindley's Standard Oil Station	Washington	
Name of Property	County	
202 E. Washington Street	Washington	
Address	City	

This form was prepared as part of a research/survey/nomination project in 2011-2012 funded by a HRDP grant from the State Historical Society of Iowa for the nomination of the Washington Downtown Historic District. The project was primarily structured to develop the nomination for the downtown, with additional research on each building documented on an Iowa Site Inventory form. The information below is taken from the table in the August 2012 draft of the nomination, with additional information documented on the property and photographs in the following sections.

Brindley's Standard Service Station - 202 E. Washington - State #92-00600 - Map #85 ~ 1 contributing building (A and C) - 1940 - Moderne gas station

Historic information:

Page 1

1940 - new Brindley's Service Station built - here through late 1950s; 1964 - Jim's Standard Service

1976 - Baskin Robbins Ice Cream

1989 - Baskin Robbins Ice Cream, 2004 - Korner Kremery opened here

2012 - The Korner Kremery

Architectural information:

Height: 1 story Walls: panels Storefront: -Windows: aluminum Architectural details: exterior clad in smooth panels, curved corner Architect/Builder: -Modifications: -

7. Narrative Description

This is a small, one story Art Moderne building on the northeast corner of the intersection of E. Washington and S. 2nd Ave. It is clad with large rectangular metal panels, and the corner facing the intersection is curved. A glass and aluminum entry door is centered on the curved corner, with two large windows on either side. The window glass does not curve. On the south elevation, approximately in the center, there is a doorway opening infilled with wood. On the far right, a large opening has been filled in with wood, and it has a side entry door and a small two-light sliding window. The north elevation is brick, with a small section that projects about four feet. It has a side entry. Metal casement windows are found to the west of the entry, and a large covered window openings and smaller window are found on the remainder of the north side. The east side is likewise brick, and it two large window opened that have been covered with wood.

8. Narrative Statement of Significance

Brindley's Standard Service Station appears to contribute historically and architecturally to the Downtown Washington Historic District. The Art Moderne gas station is unique in Washington, and it remains as one of most historically recognizable gas stations in downtown.

Page 2

Iowa Site Inventory Form Continuation Sheet

Site Number <u>92-00600</u>

Related District Number 92-00349

Brindley's Standard Oil Station	Washington	
Name of Property	County	
202 E. Washington Street	Washington	
Address	City	

The property was sold to Standard Oil Company in April 1925. The earliest known occupant of the building Standard Oil Company Station No. 112. The 1931 Sanborn map shows the earlier gas station, facing diagonally to the corner. This station was replaced by the current station by the 1943 Sanborn map. Brindley's Standard Service Station was built in 1940 for Don Brindley and Don Coates, who took over the gas station here in February 1939. Brindley's Standard Service continues to be listed here through 1956.

Evening Journal – Centennial Celebration – August 1939 - page 23 – Dan Brindley's Standard Station – opposite jail (on E. Washington) – started in 1939 – Don Brindley and Don Coates – Standard Oil Company – three fine gasolines and three fine motor oils

"Brindley's Station was Built in 1940," *Washington Evening Journal,* 60th Anniversary Edition, February 27, 1953, page 61 – Brindley's Standard Station – across from City Hall (E. Washington) – took over station in February 1939 – about year later – present station built – Standard gasolines and oils – cars washed – Don Brindley

In the 1964 city directory, it is Jim's Standard Service.

This building then underwent an interesting early adaptive reuse, with Baskin-Robbins Ice Cream Stores opening here by 1976 (photo also in Bicentennial Edition, *Evening Journal*, July 1, 1976, page 139). They continued to be located in this former gas station in 1989 (*Souvenir History of Washington, Iowa* 1989: 20). The city directory last list them here in 1991.

The building is currently occupied by The Korner Kremery, an ice cream shop. The Kreamery was located at 1057 W. Madison in 1976. The Korner Kremery was first listed here in the 1992 city directory.

9. Major Bibliographical References

City/Telephone Directories, Washington. Various publishers, various dates. Available at the Washington Public Library.

Deed Records, Transfer Books, Auditor's Office, Washington County Courthouse, Washington, Iowa.

Newspaper advertisements, various years/dates, on microfilm at Washington Public Library: Washington Evening Journal Washington Gazette Washington Press

Sanborn Map Company. "Washington, Iowa," Sanborn fire insurance maps. Pelham, NY: Sanborn Map Company, 1885, 1892, 1897, 1902, 1909, 1917, 1931, 1943.

Page 3

Brindley's Standard Oil Station Name of Property

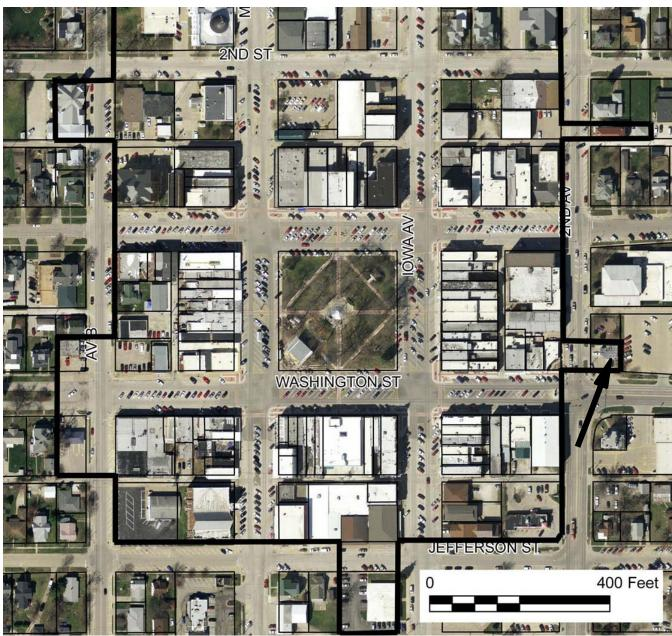
202 E. Washington Street Address

Location map

Site Number 92-00600

Related District Number 92-00349

Washington County Washington City



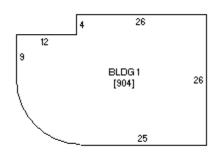
2009 aerial photograph (Washington County) – line indicates survey/research area boundary

Site Number <u>92-00600</u>

Related District Number 92-00349


Brindley's Standard Oil Station Name of Property	Washington County	
202 E. Washington Street	Washington	
Address	City	

Building plan (from assessor's website)



Historic images

Page 4



Evening Journal, July 1, 1976, p138

Site Number <u>92-00600</u>

Related District Number 92-00349

-		
Brindley's Standard Oil Station	Washington	
Name of Property	County	
202 E. Washington Street	Washington	
Address	City	

Digital photographs

Page 5



Photograph 92-00600-001 - West and south elevations, looking northeast (McCarley, September 20, 2011)

Iowa Department of Cultural Affairs State Historical Society of Iowa

Iowa Site Inventory Form Continuation Sheet

Page 6

Brindley's Standard Oil Station Name of Property

202 E. Washington Street Address Site Number <u>92-00600</u>

Related District Number <u>92-00349</u>

Washington

County

Washington City



Photograph 92-00600-002 - Detail of wall, looking northeast (McCarley, September 20, 2011)

Iowa Department of Cultural Affairs State Historical Society of Iowa

Iowa Site Inventory Form Continuation Sheet


Page 7

Brindley's Standard Oil Station Name of Property

202 E. Washington Street Address

Site Number 92-00600

Related District Number 92-00349



Photograph 92-00600-003 - North elevation, looking southeast (McCarley, September 20, 2011)

County

Washington

Washington

Iowa Department of Cultural Affairs State Historical Society of Iowa

Iowa Site Inventory Form Continuation Sheet

Page 8

Brindley's Standard Oil Station Name of Property


202 E. Washington Street Address Site Number 92-00600

Related District Number 92-00349

County Washington

Washington

City



Photograph 92-00600-004 - East elevation, looking northwest (McCarley, September 20, 2011)