Site Inventory Form State Historical Society of Iowa (November 2005)	Relationship Contributes to a	t with known o: ☑ Contribu a potential dis Status:(any tl riew & Compl	boundaries (enter i uting	own boundaries I □ De-listed □ NHL	
1. Name of Property					
historic name Wilson Block					
other names/site number	town Survey Map#	DT- 059b			
2. Location					
street & number <u>118-120 S. lowa</u>	a Avenue				_
city or town Washington			_ Uricinity, o	county <u>Washington</u>	
Legal Description: (If Rural) Towns	hip Name	Township	No. Range No.	. Section Quarter o	of Quarter
(If Urban) Subdivision Origi	` '		s) <u>Lot 7 N 22 ft. of</u>	S 44 ft.	
3. State/Federal Agency Certific	•	-			
4. National Park Service Certific5. Classification	ation [Skip this Se	ection]			
Category of Property (Check only o	ne box) Number of	Resources v	vithin Property		
☑ building(s)☐ district☐ site☐ structure☐ object	sit sti ob		If Eligible Proceedings 1	roperty, enter number of Noncontributing Noncontributing buildings sites structure objects Total	3
Name of related project report or martitle 6. Function or Use	ultiple property stud	y (Enter "N/A" if		of a multiple property exam prical Architectural Data Bas	
Historic Functions (Enter categories	from instructions)	Curr	ent Functions (En	ter categories from instruction	ons)
02E11 Commerce / grocery		020	301 Commerce / ca	afe	
02E05 Commerce / hardware		02	E Commerce / spe	ecialty store - sporting	goods
7. Description					
Architectural Classification (Ente	r categories from instruct		erials (Enter categorie	s from instructions)	
09F05 Commercial: Brick Front		foun	dation		
		_ walls	(visible material)	03 Brick	
		_ roof			
		_ othe	r		
Narrative Description (☐ SEE	CONTINUATION SI	HEETS, WHI	CH MUST BE COI	MPLETED)	
8. Statement of Significance	O (NA-wis #-3"		alladalla, -fr	malay cant Nietier et D	wite wie \
Applicable National Register Criteri X Yes No More Research Re	commended	A Property	eligibility after applying is associated with si		птепа)
☐ Yes ☒ No ☐ More Research Re		B Property	is associated with th	e lives of significant pers	ons.
Yes ⋈ No ☐ More Research ReYes ☐ No ☐ More Research Re		, ,		tectural characteristics. ormation in archeology or	history.

County Washington Address 120 S. Iowa Avenue City Washington	Site Number <u>92-00516</u> District Number 92-00349
City <u>vvastilitytori</u>	District Number 92-00349
for religious purposes.	A reconstructed building, object, or structure. A commemorative property. Less than 50 years of age or achieved significance within the past 50 years.
Areas of Significance (Enter categories from instructions)	Significant Dates
Areas of Significance (Enter categories from instructions)	Construction date
05: Commerce	1858
Significant Person (Complete if National Register Criterion B is marked above)	Architect/Builder Architect
	Builder
Narrative Statement of Significance (⊠ SEE CON	TINUATION SHEETS, WHICH MUST BE COMPLETED)
9. Major Bibliographical References	THO ATTENDED OF THE TENDER OF
Bibliography See continuation sheet for citations of the books, a	articles, and other sources used in preparing this form
10. Geographic Data	
UTM References (OPTIONAL) Zone Easting Northing	Zone Easting Northing
3	²
See continuation sheet for additional UTM references or of 11. Form Prepared By	comments
name/title Mary Patterson, Chair	Rebecca L. McCarley, consultant, Davenport
organization <u>Washington Historic Preservation Commi</u>	ssion date April 30, 2012
street & number City Hall – 215 E. Washington St	telephone <u>319-653-6584</u>
city or town Washington	state <u>lowa</u> zip code <u>52353</u>
ADDITIONAL DOCUMENTATION (Submit the following ite	ms with the completed form)
curator of the negatives or color slides, a photo/catalog sh needs to be provided below on this particular inventory site. Roll/slide sheet # Fram Roll/slide sheet # Fram Roll/slide sheet # Fram Roll/slide sheet # Fram See continuation sheet or attached photo & slide catalogy Photos/illustrations without negatives are also in this site. FOR CERTAIN KINDS OF PROPERTIES, INCLUDE THE	the site in relation to public road(s). the photos are taken as part of a survey for which the Society is to be seet needs to be included with the negatives/slides and the following e: ne/slot #
	any accignated district.
Comments:	
Evaluated by (name/title):	Date:

Iowa Site Inventory Form Continuation Sheet

Site Number_	92-00516
Related District Number	92-00349

Page 1		
Wilson Block	Washington	
Name of Property	County	
	Washington	
Address	City	

This form was prepared as part of a research/survey/nomination project in 2011-2012 funded by a HRDP grant from the State Historical Society of Iowa for the nomination of the Washington Downtown Historic District. The project was primarily structured to develop the nomination for the downtown, with additional research on each building documented on an Iowa Site Inventory form. The information below is taken from the table in the August 2012 draft of the nomination, with additional information documented on the property and photographs in the following sections.

Wilson Block - 118-120 S. lowa Avenue - State #92-00516 - Map #79 ~ 1 contributing building (A) - c.1858, c.1920s - early 20th century commercial Historic information:

118: 1858 - built for William Wilson, Jr. - hardware store, 1860s-1870s - Wm. Wilson & Bros., 1890s - Wilson Hardware

120: 1870s - Kerr & Wilson - grocery - then Wilson & Beard; 1880s - Wilson, Beamer & Co - grocery; 1890s -C.M. Stinson - grocery - then Kay & Lytle

118: 1900s-1920s - Wilson Heating Company

120: 1900-1930s - R.L. Lytle Grocery

118: 1930s-1960s - shoe store (S&N Central Shoe, 1941 - Rob-Air Footware, 1950 - Booth & Horak Shoes, 1952 - Horak Shoes, c.1955-1960s - Wittrig Shoe Store

120: 1930s-1973 - Lytle Grocery

2012 - Edge2 (118), Dodici's Shop (120)

Architectural information:

Height: 3 story Walls: brick

Storefront: remodeled - two storefronts with central entries

Windows: 1/1 windows

Architectural details: brick/concrete detail on parapet, window hoods

Architect/Builder: -

Modifications: Historic: 2-story oriel windows added after 1926; Non-historic: storefront remodels

7. Narrative Description

This is a three-story, two-storefront, brick commercial building with a two story rectangular oriel window on the second and third story of both sides. The 120 storefront has a centrally located recessed wood entry door with window. There are display windows on each side of the entry, as well as in the area that is recessed. The bulkheads are cement board with wood trim. The transom area is infilled with wood. There is a steel clad secondary entry to the second floor at the far right side of the facade. The 118 (north) storefront) has a centrally located entry door recessed with angled windows leading back to the entry. The bulkheads appear to be black structural glass. A steel clad secondary entry to the second floor at the far left side of the storefront,

Above each store front, there is a two story rectangular oriel window which covers much of the facade. These windows were added in the 1920s or early 1930s. The oriel window on the 120 (south) half is centered, with three one-over-one-light double-hung windows on the front (west) with another narrower

Iowa Site Inventory Form Continuation Sheet

Site Number _	92-00516
Related District Number	92-00349

Washington	
County	
Washington	
City	
	Washington

one-over-one-light double-hung window on each side of the oriel window. There are also two more windows, both one-over-one-light double-hung windows, the same size as the windows in the oriel. They are shorter than the window opening so there is vinyl siding infill above each window. All these windows have replacement sashes, but they retain historic stone (or concrete) sills and lintels. The oriel window is clad in vinyl siding. At the bottom of the oriel, the profile is slightly flared. The roof of the oriel is visible, and appears to be a metal roof. The oriel window on the 118 (north) half is wider and covers the south two-thirds of this half of the building. The oriel window is likewise clad in later siding, with historic photographs showing the wood detail on the window originally. Each story has four replacement one-over-one-light double-hung windows on the front (west) and one on each side. A set of paired one-over-one-light double-hung window is located to the north (left) of the oriel window on each story with historic stone (or concrete) sills and lintels.

Though the oriel windows are different, the cornice/parapet and the window details unify both halves of the building in this later 1920s or early 1930s remodel. The cornice has a band of concrete several courses below the cap, which is also concrete. There is a modified triangular pediment at each end of the parapet and also in the middle where the two buildings meet. The pediments have a concrete diamond decoration, and three small squares of concrete below the pediment.

8. Narrative Statement of Significance

The Wilson Block appears to contribute historically to the Washington Downtown Historic District. This is one of a handful of three story buildings constructed in the downtown, and the facade was updated with a remodel and addition of bay windows in the late 1920s or 1930s. This remodel is one of several on the east side of the square and significant in the history of the building and downtown.

Transfer records in Washington before 1866 do not indicate the seller or date of sale, nor do they provide a detailed property description. This property was owned by L.D. Melville & others during this time. It was transferred to Wm. Wilson Jr. & others in Feb. 1869. In March 1872, Wm. Wilson Jr. transferred the property to C.H. Wilson with a Quit Claim Deed. A comment in the *Washington Press* in March 1876 says Wm. Blair (adjacent building to the south) and C.H. Wilson & Co. are building brick rear additions to their stores. An article from the Press in July 1876 comments "C.H. Wilson & Co. have now perhaps the largest and most convenient grocer house in the city." In April 1876, an article in the Press reciting the business history of Wm. Wilson, says he came to Washington in 1856 at the age of 24 and opened a store. "He staid in that place two years, when Jonathan Wilson became a partner, and they built the three-story brick blocks where W.W. Jr., and C.H. Wilson & Co. now trade." There are no ads for this grocery business, but the 1885 Sanborn map shows hardware at 118 and grocery store at 120. The 1887 history notes that William Wilson Jr. operated his hardware store in a three story building (22 by 130) while brother Charles had operated the adjacent grocery store. The A.O.U.W. – Ancient Order of Union Workers - Hawkeye Lodge No. 1 started on the east side of the square in

Iowa Site Inventory Form Continuation Sheet

Site Number _	92-00516
Related District Number	92-00349

Washington	
County	
Washington	
City	
	Washington

Wilson's Block in January 1872. In 1879, the Legion of Honor was organized, meeting in the same lodge hall and with William Wilson Jr. as president (*History of Washington County* 1880: 558-59).

The north half of the building (118) was noted as hardware, plumber, and tin shop on the 1897 Sanborn map. The use remained the same in 1902 and 1909. The 1917 Sanborn map shows plumbing in this location. The 1910 city directory lists the Wilson Heating Company at 118 S. lowa. They continued to be listed here in the 1926 directory.

Wilson, Beamer & Co – James M. Wilson – hardware business for 10 years – grew up in business – Beamer join three years ago – hardware store on east side – William Wilson join last spring – stoves and hardware – roofing business – employ plumber Ed Walther ("Men Who Make a City," *Washington Gazette*, January 6, 1893, 5)

April 26, 1913 – Evening Journal – page 19 – Wilson Heating Company – established 1886 – J.M. Wilson – owner – specialty of warm air, hot water, steam, and vacuum heating – specialize in churches, schools, residences – over 1,000 heating plants installed in state

In 1924, C.S. Lemmon acquired this property and transferred it to Margaret Lemmon. They operated the jewelry store to the north at 116 S. Iowa. After 1926, the upper facade was remodeled in conjunction with the south half of the building at 120 S. Iowa. In the 1932 directory, Ramseyer Hatchery was listed at 118 S. Iowa. The 1935 directory lists both Modernistic Beauty Studio and S & N Central Shoe Store here. The beauty shop remained here in 1941, with Rob-Air Footware replacing the earlier shoe store. Booth & Horak Shoes were here in 1950. Horak Shoes was listed here by 1952, followed by Wittrig Shoe Store in 1956 and 1964.

Evening Journal – Washington County Centennial Celebration – July 1936 - page 35 – Modernistic Beauty Shop – east side square – opened April 1935 – Anna Springer and Glenn Robertson

Washington Evening Journal, 60th Anniversary Edition, February 27, 1953, page 130 – Horak Shoes – 26 years of history – east side of square

The south half of the building (120) continued to operate as a grocery store for the next century. The store of Kerr & Wilson evolved to C.H. Wilson & Co and then to Wilson & Beard. They became Wilson, Beamer & Co, and then it was sold to C.M. Stinson. He sold it to Kay & Lytle. This firm is listed here in the 1910 city directory. In 1900, R.L. Lytle began to operate the grocery store at 120 by himself, and by 1926 it is listed as Lytle Grocery. The Jenkins family owned both halves of the building in the early 20th century, and he bought the south half from E.R. Jenkins in July 1920. After 1926, the upper facade of the building was remodeled in Lytle Grocery continued to be listed here through the early 1950s. In 1956, it was Lytle Foods at 120 S. Iowa. Bob and Grace Lytle continued the store here until 1973.

Evening Journal, April 3, 1926, page 42 – R.L. Lytle's Grocery – store nearly 70 years in grocery business – C.H. Wilson – store established in 1857 – Wilson join in early 1870s – Kerr & Wilson – Wilson only – then Wilson & Beard – then with Frank L. Wilson until into shoe business – then associate with W.M. Beamer –

Iowa Site Inventory Form Continuation Sheet

Site Number _	92-00516
Related District Number	92-00349

Washington	
County	
Washington	
City	
	County Washington

Wilson, Beamer & Co – sold to C.M. Stinson – sold to Kay & Lytle – R.L. Lytle alone for last 26 years – east side of square

Evening Journal, Progress Edition, October 1933 - Lytle Grocery - started around 1857 - Kerr & Wilson in early 1870s - then Wilson & Beard - son Frank Wilson join - then C.H. Wilson & Son - five years - W.M. Beamer join - Wilson, Beamer, & Co - sold to C.M. Stinson - sold to Kaye & Lytle - then Lytle Grocery - Lloyd Lytle with store for 33 years

Evening Journal, Progress Edition, October 1933 - R.L. Lytle - grocer - east side - established in 1857 - under present ownership for last 33 years since 1900

Evening Journal – Washington County Centennial Celebration – July 1936 - page 19 – R.L. Lytle Grocery – east side of square – also Bob Lytle – under present management for last 36 years – store dates back 78 years (120 S. lowa)

Souvenir History of Washington, Iowa 1989: 3 - Lytle's Grocery – same location from 1857 to 1973 – Bob and Grace Lytle retired in 1973 – closed store

In 1989, Gibson's Shoe Center operated at 118 and Tober's operated at 120. In 2012, 118 is a sportswear/custom embroidery shop, and 120 is a restaurant.

9. Major Bibliographical References

City/Telephone Directories, Washington. Various publishers, various dates. Available at the Washington Public Library.

Deed Records, Transfer Books, Auditor's Office, Washington County Courthouse, Washington, Iowa.

Newspaper advertisements, various years/dates, on microfilm at Washington Public Library:

Washington Evening Journal

Washington Gazette

Washington Press

Patterson, Mary. Collection of historic postcards, images, and artifacts of Washington. Washington, lowa. Accessed 2011-12.

Sanborn Map Company. "Washington, Iowa," Sanborn fire insurance maps. Pelham, NY: Sanborn Map Company, 1885, 1892, 1897, 1902, 1909, 1917, 1931, 1943.

Wagner, William (Des Moines architect). Photographs taken of downtown Washington in 1971. In collection of Washington Historical Society, Washington, Iowa.

Site Number <u>92-00516</u>
Related District Number <u>92-00349</u>

Page 5

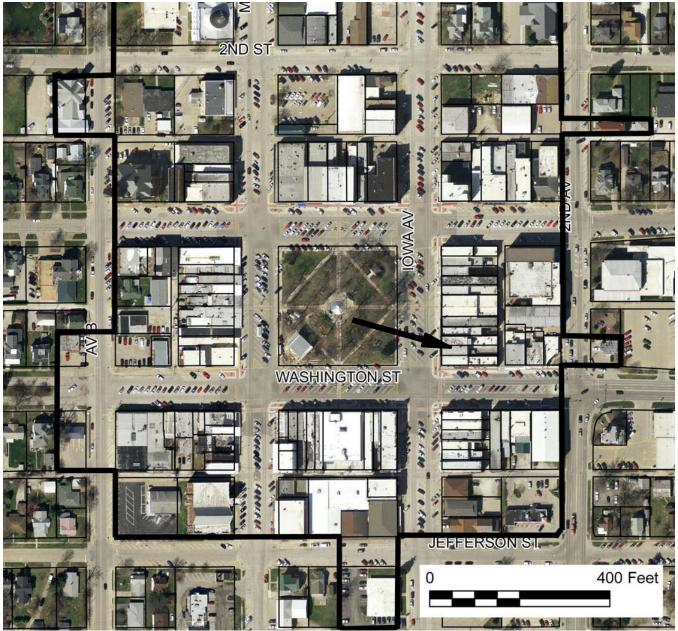
Wilson Block Washington

Name of Property County

118-120 S. Iowa Avenue Washington

Address City

Location map



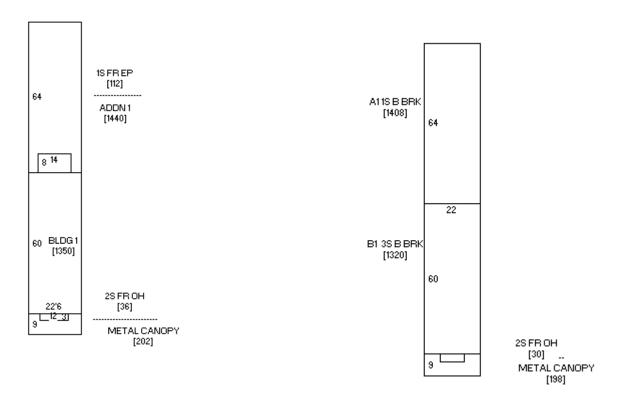
2009 aerial photograph (Washington County) - line indicates survey/research area boundary

Site Number 92-00516

Related District Number 92-00349

Page 6		
Wilson Block	Washington	
Name of Property	County	
,	,	
118-120 S. Iowa Avenue	Washington	
Address	City	

Building plan (from assessor's website)



118 120

Site Number 92-00516

Related District Number 92-00349

Page 7		_
Wilson Block	Washington	
Name of Property	County	
118-120 S. Iowa Avenue	Washington	
Address	City	

Historic images



East side of the square in the 1890s (Patterson collection)

Site Number 92-00516

Related District Number 92-00349

Page 8Wilson BlockWashingtonName of PropertyCounty118-120 S. Iowa AvenueWashingtonAddressCity



East side of the square around 1911 (Patterson collection)

Site Number 92-00516

Related District Number 92-00349

Page 9

Wilson Block	Washington
Name of Property	County
118-120 S. Iowa Avenue	Washington
Address	City



Building in late 1930s (Patterson collection)

Site Number <u>92-00516</u> Related District Number 92-00349

Page 10

Wilson Block	Washington
Name of Property	County
118-120 S. Iowa Avenue	Washington

City Address



Wilson Block in 1971 (Wagner 1971).


Site Number 92-00516

Related District Number 92-00349

<u>Page 11</u>

Wilson Block Name of Property	Washington County
118-120 S. Iowa Avenue	Washington
Address	City

Digital photographs



West side (facade) of building, looking east (McCarley, September 20, 2011).