Site Inventory Form ⊠ New □ Supplemental State Inventory No. <u>92-00498</u> Part of a district with known boundaries (enter inventory no.) 92-00349 State Historical Society of Iowa Relationship: 🖾 Contributing 🗌 Noncontributing (November 2005) Contributes to a potential district with yet unknown boundaries National Register Status: (any that apply)  $\Box$  Listed  $\Box$  De-listed  $\Box$  NHL  $\Box$  DOE 9-Digit SHPO Review & Compliance (R&C) Number \_\_\_\_\_ Non-Extant (enter year) 1. Name of Property historic name Gilmere Shell Service Station other names/site number <u>Downtown Survey Map # DT-005</u> 2. Location street & number 119 S. Avenue B vicinity, county <u>Washington</u> city or town Washington Legal Description: (If Rural) Township Name Township No. Range No. Section Quarter of Quarter (If Urban) Subdivision Original Plat Block(s) 15 Lot(s) Lot 8 - S 74' 3. State/Federal Agency Certification [Skip this Section] 4. National Park Service Certification [Skip this Section] 5. Classification Category of Property (Check only one box) Number of Resources within Property  $\boxtimes$  building(s) If Non-Eligible Property If Eligible Property, enter number of: district Enter number of: Contributing Noncontributing site buildings 1 buildings structure sites sites object structures structures objects objects Total Total Name of related project report or multiple property study (Enter "N/A" if the property is not part of a multiple property examination). Historical Architectural Data Base Number Title 6. Function or Use Historic Functions (Enter categories from instructions) **Current Functions** (Enter categories from instructions) 14D09 Transportation/road related /automotive service 14D09 Transportation/roadrelated/automotive service 7. Description Architectural Classification (Enter categories from instructions) **Materials** (Enter categories from instructions) 09F05: Commercial - brick front 10B Concrete / poured foundation walls (visible material) 03 Brick roof other **Narrative Description** (
SEE CONTINUATION SHEETS, WHICH MUST BE COMPLETED) 8. Statement of Significance Applicable National Register Criteria (Mark "x" representing your opinion of eligibility after applying relevant National Register criteria) Yes No More Research Recommended Property is associated with significant events. А Yes No More Research Recommended В Property is associated with the lives of significant persons. Yes No More Research Recommended С Property has distinctive architectural characteristics. ☐ Yes ☐ No ☐ More Research Recommended D Property yields significant information in archeology or history.

Criteria Considerations       E       A reconstructed building, object, or structure.         for religious purposes.       F       A commemorative property.         B       Removed from its original location.       G         C       A birthplace or grave.       C         D       A cemetery       Significance (Enter categories from instructions)       Significant Dates         02: Architecture       1940       Check if circa or estimated date         05: Commerce       C.1950         Significant Person       Architect/Builder         (Complete if National Register Criterion B is marked above)       Architect
02: Architecture       Construction date         02: Architecture       1940         05: Commerce       Construction date         Construction       Construction         Construction       Constru
02: Architecture       1940       ⊠ check if circa or estimated date         05: Commerce       05: Commerce       c.1950         Significant Person       Architect/Builder
05: Commerce     c.1950       Significant Person     Architect/Builder
Builder
Narrative Statement of Significance (IX SEE CONTINUATION SHEETS, WHICH MUST BE COMPLETED)
9. Major Bibliographical References Bibliography See continuation sheet for citations of the books, articles, and other sources used in preparing this form
10. Geographic Data
UTM References (OPTIONAL)     Northing     Zone     Easting     Northing       1       2         3       4
11. Form Prepared By
name/title Mary Patterson, Chair Rebecca L. McCarley, consultant, Davenport
organization <u>Washington Historic Preservation Commission</u> date <u>May 10, 2012</u>
street & number <u>City Hall – 215 E. Washington St</u> telephone <u>319-653-6584</u>
city or town <u>Washington</u> state lowa zip code <u>52353</u>
ADDITIONAL DOCUMENTATION (submit the following items with the completed form)         FOR ALL PROPERTIES         1. Map: showing the property's location in a town/city or township.         2. Site plan: showing position of buildings and structures on the site in relation to public road(s).         3. Photographs: representative black and white photos. If the photos are taken as part of a survey for which the Society is to be curator of the negatives or color slides, a photo/catalog sheet needs to be included with the negatives/slides and the following needs to be provided below on this particular inventory site:         Roll/slide sheet #       Frame/slot #       Date Taken         Roll/slide sheet #       Frame/slot #       Date Taken         Roll/slide sheet #       Frame/slot #       Date Taken         Bee continuation sheet or attached photo & slide catalog sheet for list of photo roll or slide entries.       Photos/illustrations without negatives are also in this site inventory file.         FOR CERTAIN KINDS OF PROPERTIES, INCLUDE THE FOLLOWING AS WELL       1. Farmstead & District: (List of structures and buildings, known or estimated year built, and contributing or noncontributing status)         2. Barn:       a. A sketch of the frame/truss configuration in the form of drawing a typical middle bent of the barn.
<ul> <li>b. A photograph of the loft showing the frame configuration along one side.</li> <li>c. A sketch floor plan of the interior space arrangements along with the barn's exterior dimensions in feet.</li> </ul> State Historic Preservation Office (SHPO) Use Only Below This Line Concur with above survey opinion on National Register eligibility:  Yes No More Research Recommended This is a locally designated property or part of a locally designated district.

Evaluated by (name/title):

Date:

Related District Number 92-00349

Gilmere Shell Service Station	Washington	
Name of Property	County	
119 S. Avenue B	Washington	
Address	City	
119 S. Avenue B	Washington	

This form was prepared as part of a research/survey/nomination project in 2011-2012 funded by a HRDP grant from the State Historical Society of Iowa for the nomination of the Washington Downtown Historic District. The project was primarily structured to develop the nomination for the downtown, with additional research on each building documented on an Iowa Site Inventory form. The information below is taken from the table in the August 2012 draft of the nomination, with additional information documented on the property and photographs in the following sections.

Gilmere Shell Service Station - 119 S. Avenue B - State #92-00498 - Map #68 ~ 1 contributing building (A and C) - c.1940, c.1950 - 1940s commercial modern

Historic information:

Page 1

1931 - earlier small Shell station; 1934-38 - Knauss Shell Station; 1938-43 - Garrett's Shell Station 1943-1960s - Gilmere Shell Station 2012 - Glen's Auto Repair Architectural information: Height: 1 story Walls: concrete block

Storefront: -

Windows: -

Architectural details: yellow brick with red brick accents, corner with large windows and pent roof Architect/Builder: -

Modifications: Historic: 1950s - addition of second service bay; 1962 - rear addiiton (2 by 36); Non-historic: -

#### 7. Narrative Description

This is a one story brick gas station with two garage bays on the left and the office on the right. The primary facade faces W. Washington to the south, though it has an Avenue B address to the east. The main color of the brick is tan, with red brick edging on the garages doors and a soldier course at lintel height on both facades. The garage bays have metal folding doors with two oval lights at eye level, and the left garage opening is taller than the right one. There is a wood and glass entry door with a transom above it located between the garages and the office windows at the southeast corner of the building. These office windows jog forward slightly and continued around the corner to the east side. There is plastic red brick siding on the bulkhead, and a shed-roof wood awning is located above the windows. The office windows, plastic brick bulkhead, and awning continue around the southeast corner of the building to the east facade, where there are three additional large windows for the office. The remainder of the east facade has a pair of four-light rectangular windows, composed of an upper and lower small, hopper style light with a large fixed light between them. On the right side of the east facade, there is a metal secondary entry door.

#### 8. Narrative Statement of Significance

The Gilmere Shell Service Station appears to contribute historically and architecturally to the Downtown Washington Historic District. The original form and design of the gas station is intact, as well as the late 1940s modifications to enlarge the station.

Page 2

#### Iowa Site Inventory Form Continuation Sheet

Related District Number 92-00349

Gilmere Shell Service Station	Washington	
Name of Property	County	
119 S. Avenue B	Washington	
Address	City	

A small gas station first appears here on the 1931 Sanborn map using the address 302 W. Washington Street. This gas station is replaced by a much larger station by the 1943 Sanborn map. The 1932 telephone directory, however, lists Shell Petroleum Corp. at 119 S. Avenue B. In 1935, the city directory lists Knauss Service Station at 300 W. Washington St. Per the July 1936 centennial newspaper, Guy Knauss has operated the Knauss Shell Station at the corner of W. Washington and S. Ave B for two years (*Evening Journal* – Washington County Centennial Celebration – July 1936 - page 29). The Golden Shell Fuel Station / Knauss Shell Service is located at the corner of W. Washington and B Avenue in ads in the Washington Journal (1937). The larger gas station may have been built by Knuass or subsequently Garrett, completed by the 1943 Sanborn map.

By August 1939, Cloyd Garrett operated Garrett's Shell Station at West Washington and South Avenue B (*Evening Journal* – Centennial Celebration – August 1939 page 31). The 1941 telephone directory lists Garrett Shell Service at 302 W. Washington. In May 1943, the Shell Station had a new owner, Phil Long (*Washington Journal*), who hired Les Gilmere as manager. Les Gilmere took over management in early 1943, and the station grew from one bay and three pumps to two bays and four pumps. He enlarged the drive in 1950 for better gas pump island (*Washington Evening Journal*, 60<sup>th</sup> Anniversary Edition, February 27, 1953, 96). In 1946, it is Gilmere Shell (*Washington Journal*), and in 1956, the telephone directory lists Gilmere Shell Station, as does the 1964 city directory.

It is currently Glen's Auto Repair, selling tires, batteries, fluids and oil changes.

#### 9. Major Bibliographical References

City/Telephone Directories, Washington. Various publishers, various dates. Available at the Washington Public Library.

Deed Records, Transfer Books, Auditor's Office, Washington County Courthouse, Washington, Iowa.

Newspaper advertisements, various years/dates, on microfilm at Washington Public Library: Washington Evening Journal Washington Gazette Washington Press

Sanborn Map Company. "Washington, Iowa," Sanborn fire insurance maps. Pelham, NY: Sanborn Map Company, 1885, 1892, 1897, 1902, 1909, 1917, 1931, 1943.

Page 3

Gilmere Shell Service Station

<u>119 S. Avenue B</u> Address

#### Location map

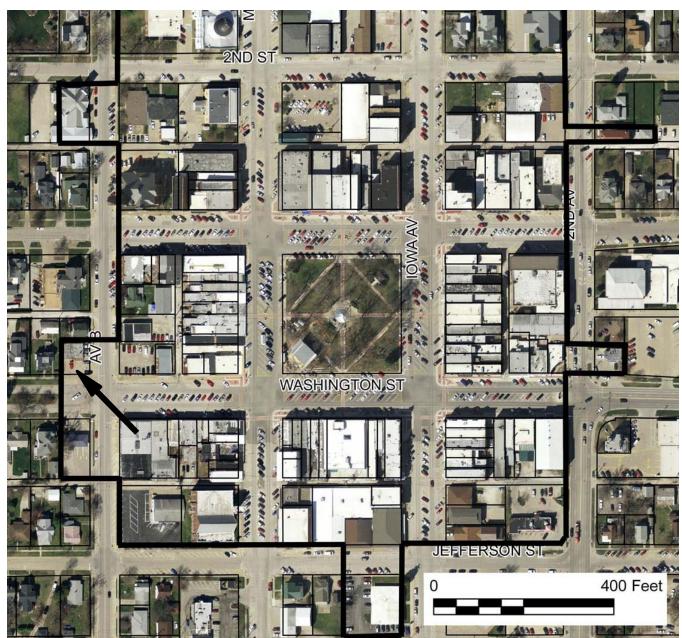
Site Number 92-00498

Related District Number 92-00349

Washington

County

Washington City



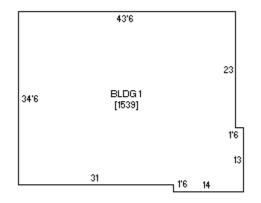
2009 aerial photograph (Washington County) – line indicates survey/research area boundary

Site Number <u>92-00498</u>

Related District Number 92-00349

Page 4		
Gilmere Shell Service Station Name of Property	Washington County	
<u>119 S. Avenue B</u> Address	Washington City	

Building plan (from assessor's website)



Page 5

Site Number 92-00498

Related District Number 92-00349

Gilmere Shell Service Station	Washington
Name of Property	County
119 S. Avenue B	Washington
Address	City

#### Historic images



Building, unknown date (Patterson collection)

Page 6

Site Number <u>92-00498</u>

Related District Number 92-00349

-		
Gilmere Shell Service Station	Washington	
Name of Property	County	
119 S. Avenue B	Washington	
Address	City	

#### **Digital photographs**



Photograph 92-00498-001 - South and east elevations, looking northwest (McCarley, September 20, 2011)

Iowa Department of Cultural Affairs State Historical Society of Iowa

# Iowa Site Inventory Form Continuation Sheet

Page 7

Gilmere Shell Service Station Name of Property


<u>119 S. Avenue B</u> Address Site Number <u>92-00498</u>

Related District Number 92-00349

Washington

County

Washington City



Photograph 92-00498-002 - South elevation, looking north (McCarley, September 20, 2011)

Iowa Department of Cultural Affairs State Historical Society of Iowa

## Iowa Site Inventory Form Continuation Sheet

Page 8

Gilmere Shell Service Station Name of Property

<u>119 S. Avenue B</u> Address Site Number <u>92-00498</u>

Related District Number <u>92-00349</u>

Washington County

,

Washington City



Photograph 92-00498-003 - East elevation, looking west (McCarley, September 20, 2011)