Site Inventory Form State Historical Society of Iowa (November 2005)	State Inventory No. ☑ Part of a district w Relationship: ☐ Contributes to a p National Register Sta 9-Digit SHPO Review ☐ Non-Extant (ente	rith known bo ☐ Contributi otential distr atus:(any tha w & Complia	oundaries (entering ⊠ Noncont ict with yet unknot at apply) □ Lister nce (R&C) Numl	ributing own boundarie d □ De-listed	<u>92-00349</u> es
1. Name of Property					
historic name Washington State	Bank				
other names/site number	town Survey Map # D	Г- 024 (23)			
2. Location					
street & number 121 S. Marion	Avenue				
city or town Washington			\square vicinity,	county <u>Wa</u>	ashington
Legal Description: (If Rural) Towns	hip Name	Township N	No. Range No	o. Section (Quarter of Quarter
(If Urban) Subdivision Origi	nal Plat Block(s) _	14 Lot(s)	<u>8 – also S 44' (</u>	of E 76' Lot 5	
3. State/Federal Agency Certific					
4. National Park Service Certific	ation [Skip this Sect	tion]			
5. Classification Category of Property (Check only o	no how) Number of Pr	sources wi	thin Proporty		
building(s)	If Non-Eligible		If Eliaible P	roperty, enter	number of:
☐ district	Enter number		Contributing		
☐ site		dings		<u>1</u>	buildings
☐ structure	sites				sites
☐ object		ctures			structures
	obje Tota			1	objects Total
Name of related project report or martitle 6. Function or Use Historic Functions (Enter categories 02D02 Commerce / financial inst	from instructions)	Curre	ne property is not par Hist nt Functions (Er	orical Architectura	al Data Base Number
7. Description Architectural Classification (Ente	r categories from instruction	ns) Mater	ials (Enter categori	es from instruction	ns)
09F05 Commerce: brick front		founda	ation		
		walls ((visible material)	03 Brick	
		roof	,		
					_
Narrative Description (☐ SEE	 CONTINUATION SHE	other EETS, WHIC	H MUST BE CO	MPLETED)	
8. Statement of Significance		,	21. 22 30	· _ - · /	
Applicable National Register Criteri	a (Mark "x" representing yo	ur opinion of eli	igibility after applying	relevant Nationa	l Register criteria)
☐ Yes ☒ No ☐ More Research Re	commended A	Property is	s associated with s	ignificant event	S.
☐ Yes ☒ No ☐ More Research Re			s associated with the		
☐ Yes ☒ No ☐ More Research Re☐ Yes ☐ No ☐ More Research Re			as distinctive arch		teristics. heology or history.

County Washington Address 121 S. Marion Avenue	Site Number 92-0024 (23)
City <u>Washington</u>	District Number <u>92-00349</u>
Criteria Considerations □ A Owned by a religious institution or used for religious purposes. □ E A reconstructed buildirest A commemorative properties. □ B Removed from its original location. □ G Less than 50 years of the standard st	
Areas of Significance (Enter categories from instructions) Significant Date Construction date 1951 Other dates, including 1974, 2000	☐ check if circa or estimated date
Significant Person (Complete if National Register Criterion B is marked above) Architect/Builde Architect Cannon Moss Bright	ygger & Associates, Spencer IA
Narrative Statement of Significance (⊠ SEE CONTINUATION SHEET	S, WHICH MUST BE COMPLETED)
9. Major Bibliographical References	
Bibliography \square See continuation sheet for citations of the books, articles, and other sources 10. Geographic Data	s used in preparing this form
UTM References (OPTIONAL)	Sting Northing OSS
See continuation sheet for additional UTM references or comments	
11. Form Prepared By	
name/title Mary Patterson, Chair Re	becca L. McCarley, consultant, Davenport
organization Washington Historic Preservation Commission	date <u>April 23, 2012</u>
street & number City Hall – 215 E. Washington St	telephone <u>319-653-6584</u>
city or town <u>Washington</u> s	tate <u>lowa</u> zip code <u>52353</u>
ADDITIONAL DOCUMENTATION (Submit the following items with the completed	form)
 FOR ALL PROPERTIES Map: showing the property's location in a town/city or township. Site plan: showing position of buildings and structures on the site in relation to p. Photographs: representative black and white photos. If the photos are taken a curator of the negatives or color slides, a photo/catalog sheet needs to be included needs to be provided below on this particular inventory site:	Date Taken
c. A sketch floor plan of the interior space arrangements along with the barn's State Historic Preservation Office (SHPO) Use Only Below This Line	exterior dimensions in feet.
Concur with above survey opinion on National Register eligibility: \square Yes \square \cap This is a locally designated property or part of a locally designated distri	
Comments:	
Evaluated by (name/title):	Date:

Iowa Department of Cultural Affairs State Historical Society of Iowa

Iowa Site Inventory Form Continuation Sheet

Site Number	92-00565
Related District Number	92-00349

Page 1		
Washington State Bank	Washington	
Name of Property	County	
121 S. Marion Avenue	Washington	
Address	City	

This form was prepared as part of a research/survey/nomination project in 2011-2012 funded by a HRDP grant from the State Historical Society of Iowa for the nomination of the Washington Downtown Historic District. The project was primarily structured to develop the nomination for the downtown, with additional research on each building documented on an Iowa Site Inventory form. The information below is taken from the table in the August 2012 draft of the nomination, with additional information documented on the property and photographs in the following sections.

Washington State Bank - 121 (119-123) S. Marion Avenue - State #92-00565 - Map #63 \sim 1 non-contributing building - 1951, 1973,

2000 remodel

Historic information:

(1883-1902 - First National Bank)

(1902-1912 - Citizens Savings Bank)

(1912-1932 - Commercial Savings Bank; 1932-1950 - Washington State Bank)

1950 fire destroyed bank - Washington State Bank rebuilt at 121-123

1974 - bank expanded into 119 (Fern Pastry Shop here 1940s-1970s) and remodeled façade of both building to unite them

2000 - bank expanded into 117 - façade remodel to connect buildings

2012 - Washington State Bank

Architectural information:

Height: 1 story Walls: brick

Modifications: Historic: -: Non-historic: 1973 - first facade remodel - expand into bldg to north (119) as well:

2000 - second façade remodel, expanded north into 117 and annexed west bldg on Washington

7. Narrative Description

This two story brick bank was remodeled in 2000. The remodeling included the annexation of the building to the north at 117 S. Marion Avenue (#92-00564) and a connection built to the one to the west at 210 W. Washington Street (#92-00610). The building at 117 S. Marion Avenue is taller than the corner bank building, which was built in 1951 after fire destroyed the earlier bank building at 121-125 S. Marion. An earlier remodeling in 1974 annexed the building at 119 S. Marion Avenue; this building can no longer be distinguished as having been a separate building.

The current exterior is red brick with tan brick arches which extend from a limestone band at sidewalk level to the top of the tall narrow arch double-height windows. The windows have dark tinted glass which also covers the bulkhead below the windows down to the limestone band, and also the area between the first story and second story windows, making them appear to be a single two story window. There are three double-height windows on the main facade (S. Marion), and four more on the south facade (W. Washington Street). A tan brick arch above a horizontal canopy over the main door has the initial W S B in script over the canopy. The primary entry has double doors. The south side has four double-height windows, and a secondary entry on W. Washington Street is found in the west bay.

Iowa Department of Cultural Affairs State Historical Society of Iowa

Iowa Site Inventory Form Continuation Sheet

Site Number _	92-00565
Related District Number	92-00349

Page 2		
Washington State Bank	Washington	
Name of Property	County	
121 S. Marion Avenue	Washington	
Address	City	

This area is the glass-enclosed connection between the original bank building and the office building to the west. It has dark tinted glass, double doors, and a fixed light on each side of the doors. Above the entry there is a brick band with the name of the bank in metal letters, and above that is a large fixed light in which the glass mullions create a large arch. This entry addition was newly constructed in 2000. The applied cornice has dentil molding, and at each corner and at the intersections where it meets annexed buildings, there is a hanging vertical pilaster.

8. Narrative Statement of Significance

Washington State Bank is non-contributing in the Washington Downtown Historic District, due to the significant exterior remodel in 2000.

A bank has been located on this corner since the 1860s. First National Bank opened for business here on May 1, 1865, replacing the old State Bank that operated from 1859 to 1865. In 1883, a fire on the west side of the square destroyed the bank building as well as the five stores to the north. First National Bank rebuilt on this site, the corner storefront at 123. The south third of Lot 8 was transferred from First National Bank to Citizens Savings Bank on March 6, 1902. The former had merged into the latter, and in 1908 Citizens National Bank also merged into Citizens Savings Bank. In 1909, C.H. Keck was president; C.M. Keck, Frank Stewart, and Ira Sproull were vice-presidents; and Frank R. Sage was cashier (Burrell 1909, Vol. 1: 372). While the 1897 map shows the corner bank at 123 only, the 1902 Sanborn map shows the bank on the east half of the south two-thirds of Lot 8, now a double-width building at 121-123 S. Main Street. By 1909, the bank constructed an independent office building as a rental property at the west portion of this lot, facing W. Washington to the south (see #92-00610, 208-210 W. Washington). The south 44' of Lot 8 (bank at corner and this building to west) was then transferred from Citizens Savings Bank to Commercial Savings Bank on June 29, 1912. The latter was created with the merging of Citizens Savings Bank and Washington County Savings Bank in 1912, with Charles H. Keck, president; Frank Stewart, vice president; C.M. Keck, vice president; S.W. Livingston, vice president; and D.J. Ross, cashier. The 1917 and 1931 Sanborn maps show the same footprint and uses as the 1909 map. Commercial Savings Bank operated here until 1932.

Through receivership, the building of the closed bank was transferred to the new Washington State Bank in March 1932. The office building (lot 56 feet by 44 feet starting in the southwest corner) to the west was sold separately by the receiver to H.E. Keeley. Washington State Bank was organized in 1932 by prominent business leaders, and it was a member of the F.D.I.C. Officers in 1939 were Glen N. Barclay, president; John F. Foster, chairman of board; Lee A. Holland, vice president; Frank L. Kos, cashier; and Charles M. Barclay, assistant cashier ("Washington State Bank," Centennial Edition, *Evening Journal*, August 1939, 81).

In July 1950, the Washington State Bank building burned and was demolished. In 1951, the bank reopened in a new building. A photograph appeared of the new modern, up-to-date, and convenient

Iowa Department of Cultural Affairs State Historical Society of Iowa

Iowa Site Inventory Form Continuation Sheet

Site Number _	92-00565
Related District Number	92-00349

Washington	
County	
Washington	
City	
	County Washington

banking quarters in the 1953 newspaper. At this time, the two banks in Washington had combined deposits of \$6.5 million. Officers were John F. Foster, chairman; George L. McDaniel, president; Lee A. Holland, executive vice president; Frank L. Kos, cashier; Logan T. Hellman and Milo M. Orris – assistant cashier (*Washington Evening Journal*, 60th Anniversary Edition, February 27, 1953, 11-12).

In 1974, Fern Pastry Shop to the north at 119 S. Marion closed, and the building was reduced in height and combined into the bank at 121-123 S. Marion, with facade work to unite the buildings. The work added a layer of large marble squares to the entry facade and pilasters between the windows. A new cornice was created which had vertical ridges over the windows and a smooth surface above the pilasters. Washington State Bank continued to operate in this triple-width space through the 1980s and 1990s.

The most recent remodeling for Washington State Bank in 2000 annexed the taller two-story building at 117 S. Marion, formerly the Joe Falk Company (#92-00564), and the office (Keeley) building to the west at 208-210 W. Washington Street (#92-00610). The area between the Keeley building and the rear of the bank was enclosed and housed a new elevator and handicapped accessible entrance to the second floor of the bank, as well as to the Keeley building. Washington State Bank continues to operate here in its enlarged facilities.

9. Major Bibliographical References

City/Telephone Directories, Washington. Various publishers, various dates. Available at the Washington Public Library.

Deed Records, Transfer Books, Auditor's Office, Washington County Courthouse, Washington, Iowa.

Newspaper advertisements, various years/dates, on microfilm at Washington Public Library:

Washington Evening Journal Washington Gazette Washington Press

Patterson, Mary. Collection of historic images of Washington. Washington, IA.

Sanborn Map Company. "Washington, Iowa," Sanborn fire insurance maps. Pelham, NY: Sanborn Map Company, 1885, 1892, 1897, 1902, 1909, 1917, 1931, 1943.

Wagner, William (Des Moines architect). Photographs taken of downtown Washington in 1971. In collection of Washington Historical Society, Washington, Iowa.

Washington State Bank Calendar, 2007. Published by Washington State Bank, Washington IA. No printer's name or other credits. Copy on file with City of Washington Historic Preservation Commission.

Site Number <u>92-00565</u>
Related District Number <u>92-00349</u>

Page 4

Washington State Bank Washington

Name of Property County

121 S. Marion Avenue Washington

Address City

Location map

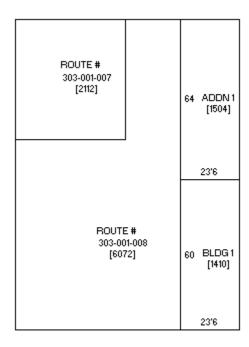


2009 aerial photograph (Washington County) - line indicates survey/research area boundary

Site Number <u>92-00565</u>
Related District Number <u>92-00349</u>

Page 5	
Washington State Bank	Washington
Name of Property	County
121 S. Marion Avenue	Washington
Address	City
121 S. Marion Avenue	Washington

Building plan (from assessor's website)




Bank 117

Site Number <u>92-00565</u>
Related District Number <u>92-00349</u>

Page 6		
Washington State Bank	Washington	
Name of Property	County	
121 S. Marion Avenue	Washington	
Address	City	

Historic images




West side of square in 1930s (Patterson collection)

Site Number <u>92-00565</u>
Related District Number <u>92-00349</u>

Page 7

Washington State Bank	Washington	
Name of Property	County	
121 S. Marion Avenue	Washington	
Address	Citv	



Historic photographs after 1951 construction on 2007 bank calendar

Site Number <u>92-00565</u>
Related District Number <u>92-00349</u>

Page 8	
Washington State Bank	Washington
Name of Property	County
121 S. Marion Avenue	Washington
Address	City



Building in 1971 (Wagner 1971)

Site Number <u>92-00565</u>
Related District Number <u>92-00349</u>

Washington	
County	
Washington	
City	
	County Washington



S. Marion


Side of building in 1971 (Wagner 1971)

Site Number 92-00565

Related District Number 92-00349

Page 10

Washington State Bank	Washington	
Name of Property	County	
121 S. Marion Avenue	Washington	
Address	Citv	



Historic photographs after 1974 remodel on 2007 bank calendar

Site Number <u>92-00565</u>
Related District Number <u>92-00349</u>

Page 11

Washington State Bank Name of Property	Washington County	
121 S. Marion Avenue Address	Washington City	



Evening Journal, July 1, 1976, p127

after 1974 remodel and expansion into 119

Site Number <u>92-00565</u> Related District Number 92-00349

<u>Page 12</u>		
Washington State Bank	Washington	
Name of Property	County	
	·	
121 S. Marion Avenue	Washington	
Address	City	
	•	

Digital photographs



Photograph 92-00565-001 - South and east elevations, looking northwest (McCarley, September 20, 2011)

Site Number <u>92-00565</u>
Related District Number <u>92-00349</u>

Page 13

Washington State Bank Name of Property	Washington County
121 S. Marion Avenue	Washington
Address	City



Photograph 92-00565-002 - South elevation, looking northeast (McCarley, September 20, 2011)